# Sustainable Fisheries Management Program for Lake Mainit

PHASE II: Comprehensive Resource Assessment FINAL REPORT



## Sustainable Fisheries Management Program for Lake Mainit

## Phase II. Comprehensive Resource Assessment

# **Final Report**

**Trepared** by

MSU at Naawan Foundation for Science and Technology Development (MSUNFSTDI)

MSU Naawan Campus 9023 Naawan, Misamis Oriental

June 2009

### **PROJECT INFORMATION**

| Implementing Agency: | Mindanao State University at Naawan Foundation for Science<br>and Technology Development, Inc. (MSUNFSTDI)<br>MSU Naawan Campus<br>9023 Naawan, Misamis Oriental, Philippines<br>email: <i>msunfoundation@yahoo.com</i> |
|----------------------|---|
| Funding Agencies:    | DAR-13 IFAD-Northern Mindanao Community Initiatives in<br>Resource Management Program (NMCIREMP), Lake Mainit<br>Development Alliance (LMDA), and PCAMRD-DOST   |

#### **Project Team Composition:**

| Dr. Asuncion B. de Guzman | - | Project Leader                                      |
|---------------------------|---|---|
| Dr. Wilfredo H. Uy        | - | Study Leader, Aquatic Biodiversity & Fisheries      |
|                           |   | Assessment  |
| Dr. Jessie G. Gorospe     | - | Study Leader, Population Biology & Fish Stock       |
|                           |   | Dynamics  |
| Prof. Alita E. Openiano   | - | Study Leader, Socio-Economics and Institutional     |
|                           |   | Arrangements  |
| Prof. Rodrigo E. Acuña    | - | Member, Aquatic Biodiversity & Fisheries Assessment |
| Mr. Rey L. Roa            | - | Member, Aquatic Biodiversity & Fisheries Assessment |
| Mr. Jerry P. Garcia       | - | Member, Population Biology & Fish Stock Dynamics    |
| Ms. Marilou M. Ologuin    | - | Member, Socio-Economics and Inst'l Arrangements     |
| Jayrald R. Santamina      | - | Science Research Assistant                          |

*Citation: This report should be cited as follows:* 

De Guzman, A.B., W.H. Uy, J.G. Gorospe, A.E. Openiano, R.E. Acuña, R.L. Roa, J.P.Garcia, M.M. Ologuin and J.R. Santamina. 2009. Sustainable Fisheries Management Program for Lake Mainit. Phase II: Comprehensive Resource Assessment. Final Report. MSU at Naawan Foundation for Sciene and Technology Development, Inc. Funded by the International Fund for Agricultural Development-Northern Mindanao Community Initiatives in Resource Management (IFAD-NMCIREMP), Department of Agrarian Reform 13, Lake Mainit Development Alliance (LMDA) and PCAMRD-DOST. 73p.

Lake Mainit is an important shared resource of Agusan Norte and Surigao del Norte, distinguished as the deepest (219.35 meters) and fourth largest (17,060 ha) lake in the Philippines, with a shoreline of 62.1 km long and a watershed area of 87,072 ha. Twenty-eight river tributaries contribute to the water volume of Lake Mainit, which is drained by a single outlet – the 29 km Kalinawan River that flows into Butuan Bay.

Earlier studies conducted in 1980-81 by Pauly, et al. (1990) and in 1997-98 by Galicia & Lopez (2000) showed that Lake Mainit supports a high diversity of aquatic fauna and a thriving freshwater fishery. On the other hand, the lake and river fisheries are rapidly being depleted due to unsustainable or destructive fishing practices, too many fishers, highly diversified fishing technology, and lack of enforcement of fisheries and environmental policies. Income from fishing is no longer sustainable in many areas, and lakeshore communities fear that rare and endemic fishes in the lake will be lost due to overfishing.

Lake Mainit has rich aquatic resources that can be developed to optimize economic benefits to surrounding communities, however, fisheries management interventions are necessary in order to conserve the lake resources, protect remaining biodiversity and sustain incomes of fishers. The last comprehensive assessment was done more than 25 years ago (Pauly et al. in 1980-81), and effective planning depends on reliable and updated information to guide decision-making and the formulation of a holistic and integrated framework for sustainable fisheries management.

The Sustainable Fisheries Management Program for Lake Mainit is a project implemented by the Mindanao State University at Naawan through the MSUN Foundation, Inc. in three phases over a period of three years that started in July 2007. The long-term goals of the project are to establish a comprehensive fisheries management program to sustain its fishery resources, promote equitable access and utilization, and improve quality of life of lakeshore communities through enhanced economic well-being. Among the specific objectives of the project are to a) updated data on aquatic biodiversity of Lake Mainit, b)generate a comprehensive profile on status of the lake and riverine fisheries , c) provide an updated socio-economic profile of fisherfolk around the lake, and d) identify & evaluate existing intervention programs and institutional arrangements prevailing in Lake Mainit.

This report presents the results of the Comprehensive Resource Assessment (Phase II) and incorporates the Inception Report prepared under the Rapid Resource Appraisal (Phase I). The SFM Program for Lake Mainit is funded by the International Fund for Agriculture Development-Northern Mindanao Community Initiatives in Resource Management Project (IFAD-NMCIREMP) of the Department of Agrarian Reform (Caraga Region), Lake Mainit Development Alliance (LMDA), and the Philippine Council for Aquatic and Marine Research and Development (PCAMRD-DOST). The report covers the subcomponents of Aquatic Biodiversity and Fisheries Assessment, Population Biology and Stock Dynamics, and Socio-Economics and Intervention Programs. Highlights of the results had been presented to the Lake Mainit LGUs at the SFM Planning and Validation Workshop on October 22, 2008. Comments and suggestions from the validation workshop had been incorporated in the final report.

#### **Aquatic Biodiversity and Fisheries**

Rapid resource appraisal conducted between August and October 2007 and the comprehensive resource assessment conducted from November 2007 to September 2008 report that 41 species of finfish, 5 crustaceans, 10 mollusks and 15 aquatic plants, occur in Lake Mainit and its outlet Kalinawan River. The number of finfish species presently found in the lake exceeds the 37 species reported by Pauly et al. (1990), however, 13 species listed in earlier are not reported in the present study. More than 65% of the fish are migratory between the lake and Butuan Bay through Kalinawan River. Some species have virtually disappeared while populations of previously abundant species (such as the giant mottled eel *Anguilla marmorata*) have significantly dwindled. Results show that a species changeover has occurred, possibly a result of overfishing, exotic species introductions, and declining water quality of the lake. Invertebrate fauna (mollusks and crustaceans) are not very diverse compared to marine communities. The most common mollusk are the snails called locally as *Ige, kuhol* and *suso*, while the most common crustaceans are the freshwater shrimps *ulang* and *isik*.

Very diverse aquatic vegetation occurs in most shallow parts of the lake, dominated by *Vallisneria* sp. (*lusay*), and *Hydrilla vertilicillata* (*dugman*), forming extensive underwater vegetation. The dominant emergent plant in the lake is the *paguse* (*Nelumbo nucifera*), while the river is dominated by the floating plants represented by *Echornia crassipes* (water lilies). The floating water lily or hyacinth occurs most abundantly along the river entrance at Jabonga and drifts along Kalinawan River. Piling up of these plants along the narrow portions of the river often caused water backflow, contributing to higher water levels during *guob* or flood season.

Fisheries assessment was conducted through monthly monitoring of fish catch and effort by local enumerators or research partners in the six LGUs. Recorded fish catch from six municipalities between August 2007 and September 2008 amounted to 274.15 tons. Extrapolating our estimates based on 14 monitoring months and 28 monitored landing areas yields an estimated annual fisheries production of 620.0 tons, which is only about 4.1% of the 1980-81 yield (15,108 t) reported by Pauly et al. (1990). *Pijanga* made up 51.4% of the total catch from the lake while *Lampohon* comprised 38.9% of the total fish catch from Kalinawan River. Local research partners noted that a large portion of the pijanga catch is exported to other areas, such as Butuan City, which explains why only a small amount is retained and sold in local markets around the lake.

Lake Mainit and Kalinawan river are two distinct ecosystems with differences in fishery resources. Two species of goby, the *pijanga* (*Glossogobius giuris*) and *bugwan* (*Hypseleotris agilis*), are important native species of the lake, and still occurs but in much reduced abundance than around late 1990s (Galicia and Lopez, 2000). The introduced *tilapia* is also abundant in the Lake, together with other common fishes such as *carpa, hayuan*, and *luyab*. The most productive fishing gear in both the lake and river is the *pukot* (gillnet), while *baling* (beach seine) remains efficient particularly in the municipality of Mainit, Surigao del Norte where this gear still operates. Average catch rates of major gears range from 8.3 kg/unit/day (*bungsod*) to as much as 70 kg/unit/day (*pukot palutaw*), although the latter value is based on only a single observation. A type of encircling gillnet locally called *surit* also lands abundant catches in Tubay, Agusan del Norte along Kalinawan River. Total recorded

fish catch for the period 2007-2008 was highest in Kitcharao and Mainit where a large number of fishers was also monitored. Average catch (kg) per fisher, however, is highest in Jabonga as a result of fewer fishers, followed by Mainit and Tubay. It can be noted that the large average catch per fishing effort (CPUE) in Mainit is contributed by catches from *baling*, which is already a banned gear in other municipalities around the lake. Present annual catch of *pijanga* (142.5 t) is about 63% of the 1997-98 production reported by Galicia and Lopez (2000), indicating dwindling of goby stock in less than 10 years.

#### **Population Biology of Lake Mainit Fishes**

Lake Mainit has a very diverse fish community - classified into three different groups, namely, true freshwater fishes (lake and riverine), amphidromous fishes and catadromous fishes. Detailed biological analysis was conducted on only two major fishes in the lake, namely, *pijanga* (*Glossogobius giuris*) and *bugwan* (*Hypseleotris agilis*), which were also studied by Galicia and Lopez (2000). Monthly collection of fish samples was made from catches of *pukot* and *baling*. All individuals were measured for total length and body weight, and dissected to determine sex and gonadal maturity.

The *bugwan* sampled between August and November had a size range of 5.1-18.0 cm, which is smaller than the size range of 4.0-18.5mm studied by Galicia and Lopez (2000). Specimens of *pijanga* had a size range 5.0-24.1 mm, again smaller than reported size range of 2.5 to 30.5 mm by Galicia and Lopez (2000). The present results indicate that both *bugwan* and *pijanga* are generally smaller now than in the 1990s. Large proportion of mature or spawning individuals of *bugwan* were observed between November and February, while in *pijanga* occurred between January and April. Results of gonadal maturity agree with those of Galicia & Lopez's (2000) that spawning in both species occurs throughout the year, but defined peaks were observed during which spawning would be more pronounced. Sex ratios in both species favor the females, while length-weight relationships indicate that both gobies exhibit a positive allometric growth (i.e. increase in weight is faster than length).

Results of length-frequency analysis by *FiSAT* obtained the following parameters on population dynamics for *H. agilis*: asymptotic length,  $L\infty = 19.16$  cm; Growth rate, K = 0.27; Total mortality, Z = 1.55; Natural mortality, M = 0.87; Fishing mortality, F = 0.66 and Exploitation Rate, Exploitation rate, E = 0.43. For *G. giuris* the following parameters were obtained:  $L_{\infty} = 25.73$ cm; K = 0.27; Z = 1.62; M = 0.82; F = 0.80; E = 0.50. Recruitment pattern is bimodal for both gobies. Length-weight parameters and feeding habits were also studied for seven other commercially important species of finfish, all showing allometric growth. Major commercial fishes from Lake Mainit can be classified as carnivores, omnivores, and detritivores. Carnivorous fishes from Lake Mainit include the mudfish (*C. striata*), the golden tank goby (*G. celebius*), the white goby (*G. giuris*), and the Mainit eleotrid (*H. agilis*). Omnivorous fishes include the walking catfish (*Clarias batrachus*) and the Nile tilapia (*O. niloticus*), while detritivorous fishes are represented by the common carp (*C. carpio*).

#### **Socio-Economics and Intervention Programs**

The municipalities along Lake Mainit and Kalinawan River are classified as fourth (Mainit, Jabonga, and Santiago) to fifth class (Alegria, Kitcharao, and Tubay) economies based on the LGU's average annual income in the last three calendar years. Fisherfolk communities around Lake

Mainit and environs have diversified livelihoods, clearly a response to depleted incomes from fishing. For full time fishers, fishing in Lake Mainit and Kalinawan River is the main source of income (85%), followed by farming (12%). Other minor income-generating activities are operating a sari-sari store, engaging in small-scale mining and many others. For part time fishers, farming is the main source of income supplemented by fishing and other livelihood options especially in Jabonga and Santiago.

A survey of the fishing effort across six municipalities around Lake Mainit (Mainit, Alegria, Kitcharao and Jabonga) and along Kalinawan River (Santiago and Tubay) showed that some 1,754 fishers and 1,546 fishing boats are involved in Lake Mainit fisheries. Majority of the fishing boats are non-motorized *bancas* or *bandong* except in Tubay where motorized exceeded the non-motorized boats. Kitcharao and Tubay has the most number of the fishers, however, most of Tubay fishermen actually fish in Butuan Bay more than in Kalinawan River. A total of 36 kinds of fishing gear are being used by fishermen in Lake Mainit and along Kalinawan River, with Mainit and Jabonga having the most diversified fishing activities. The most commonly used gears are various modifications of hook-and-line or *pasol/bingwit*, gillnet (*pukot*), fish traps (*timing*), spear (*pana*) and the modified cast net or *laya*.

The volume of catch landed daily around Lake Mainit varies widely among fishing gears, from as low as 1.5-5.0 kg/day or trip to as high as 150 kg/day landed by *baling*, although such a large catch is quite rare. Fish traps such as *timing* and *bantak* are popular in Lake Mainit because of their simple operation and relatively higher volume of catch. Catch of *timing* reaches up to 100 kg during *guob* although normally the catch ranges from less than 5kg to 20 kg. Majority of the catch is sold in local markets around the lake, except for large catches of carps and *pijanga* which are sold in the cities of Butuan, Surigao, and Cabadbaran, and as far as Iligan City and Marawi City.

Incomes derived from fishing varied among fishers in Lake Mainit and Kalinawan River depending on the type and number of gears they operate and on the fishing season. Average daily income per fisher ranges from P223 during the lean months to as much as P1,537 during the peak season. Certain gears have meager incomes during the lean fishing season, such as *bingwit, taan,* and *pukot.* Gears such as *baling, pana, laya, bungsod,* and *timing* seem to be quite profitable, earning moderate daily incomes even during lean months, and potentially large incomes during peak seasons when they experience "jackpot" catches.

The pattern of expenditures of a fishing household around Lake Mainit comprise of four basic components, namely: food (rice, viand and groceries), educational expenses (fare, allowance, and tuition), payment for basic amenities (medicine, water and light/electricity) and other miscellaneous expenses. The biggest chunk goes to food, comprising 57-69% of the daily budget of a family. Results show that the average household around Lake Mainit needs Php228-353 to cover their basic daily requirements. Monthly household expenses range from Php8,270 (Alegria) to about Php12,829 (Jabonga). Education is regarded as important expense item by most fisherfolk, spending from Php990 to Php2,230 on tuition, daily fare and allowance. Results indicate that monthly incomes of the average fisher during lean months of about Php6,700 is not enough to meet monthly expenses in most cases. On the other hand, most fishers spend a substantial sum on miscellaneous expenses such as cigarettes, cellphone load, gambling bets for card and number games, and 'snacks' that include alcoholic drink

Fishers around Lake Mainit recognize that their daily income from fishing can hardly meet the basic family expenditures, thus, many of them and their family members are engaged in other forms of income-generating activities to supplement income from fishing. These activities range from farming, livestock raising, driving motorcycle (*habal-habal*), fish vending, providing labor services and many other alternative sources of income. A popular economic activity in certain lakeshore communities of Alegria and along the riverbanks of Kalinawan River in Santiago is gold panning or mining for nickel, copper and other minerals.

Lake Mainit and its surrounding municipalities have attracted the attention of various programs and projects introduced to the communities. Intervention programs range from support for various livelihood options (such as livestock raising), credit facilities for financial assistance, health care, infrastructure, and environmental programs such as tree planting.

The residents of lakeshore communities around Lake Mainit identified several issues and concerns in connection with fisheries-based livelihood, living conditions and sociopolitical situation around the lake. The most common concerns include declining fish catch and poor income, resource use conflicts, degrading quality of lake water, and poor or ineffective management or governance. The role of LMDA as an alliance of local government units is recognized as crucial to the successful implementation of all resource and environmental management programs for Lake Mainit and its associated river systems. Integrating fisheries management to the Lake Mainit development agenda is an important step in implementing a holistic, sustainable resource management program for the present and future generations of fishers.

Lake Mainit is a highly productive wetland ecosystem which has, naturally, attracted the attention of many government agencies and non-government organizations (NGOs) alike. Local communities around the Lake are also politically active, with more than 50 people's organizations (PO's) and local organizations involved in various livelihood and resource management initiatives. At least 21 international organizations, 12 national line agencies and 3 academic institutions have come to Lake Mainit for a variety of social, economic and research interventions. The intervention programs are categorized arbitrarily into the following: livelihood options, credit facilities for financial assistance, health care, infrastructure, and environmental programs.

#### **Management Implications and Recommendations**

Results of the fisheries resource assessment project have indicated that fish production from the lake has been rapidly declining over the last two decades, and that most fishers earn marginal incomes barely enough to meet basic daily needs such as food, education of children, and health. Lake Mainit experiences the typical syndrome of a threatened fisheries: biodiversity loss, high fishing pressure, use of unsustainable fishing gears and methods, declining fish catch and catch-per-unit-effort, decreasing size of fish caught, and marginal or meager fisher incomes.

Among the recommended measures to sustain the lake's fisheries are: a) establishment of closed season and protected areas to protect spawning of goby; b) Regulate fishing effort through regular (annual) fisherfolk, boat, and gear registration; c) complete ban of *baling* in the municipality of Mainit; and d) establishment of land-based income-generating activities to alleviate fishers' income and reduce pressure on the lake's fishery resources.

### Acknowledgment

This Final Report is a product of an active collaboration among institutions and individuals whose invaluable support we acknowledge here with sincere gratitude and appreciation:

- The Department of Agrarian Reform Caraga Region, implementing the International Fund for Agriculture Development-Northern Mindanao Community Initiatives in Resource Management (IFAD-NMCIREMP), for the generous funding and administrative support;
- The Lake Mainit Development Alliance (LMDA) through its Project Director, Engr. Kaiser B. Recabo and his program staff, for providing funding and the highly appreciated administrative and technical support;
- The MSU Naawan Foundation, Inc. for its efficient financial management of the project and its Board of Trustees for the understanding, administrative support and inspiration it accorded the project team through some trying periods;
- The Mindanao State University at Naawan for providing the financial management in the Phase I of the project and an unwavering administrative support that saw the project to its completion;
- Hon. Erlpe John M. Amante, Governor of Agusan del Norte and Chair, LMDA, and Hon. Robert Ace S. Barbers, Governor of Surigao del Norte and their staff: Mr. Larry Hinaloc, Ms. Carmel Ratso, and Ronald Matela;
- The mayors of the six municipalities around Lake Mainit for their encouraging administrative assistance through the Municipal Agriculture Office:
  - Hon. Dominador G. Esma, Jr. Alegria, Surigao del Norte
  - Hon. Ramon B. Mondano Mainit, Surigao del Norte
  - Hon. Aristotle E. Montante Kitcharao, Agusan del Norte
  - Hon. Glicerio M. Monton, Jr. Jabonga, Agusan del Norte
  - Hon. Franklin D. Lim Santiago, Agusan del Norte
  - Hon. Fidel E. Garcia, Jr. Tubay, Agusan del Norte
- The Municipal Agriculturists of the six municipalities and their staff who have been faithful partners in this project undertaking: Ms. Bencula T. Dandan (Alegria), Ms. Virgentina Garido (Mainit), Mr. Raul M. del Aqua (Kitcharao), Mr. Sahibbon B. Julasiri (Jabonga), Mr. Dominador A. Burgos (Santiago), and Mr. Alfeo Tumulak (Tubay);
- The IFAD-NMCIREMP program, under the leadership of NMCIREMP Dir. Antonio B. Menor, for committing funds for the completion of the Fisheries Resources Assessment component; and for the support and coordination of Mr. Sid Lagahit, Fisheries Resource Specialist; Mr. Alex delos Santos, Finance Officer, and Ms. Virginia Verora, Chief Operations Officer.

We especially acknowledge the invaluable assistance of our Local Research Partners in the gathering of monthly fisheries data presented in this report:

- Mr. Joelito Senturias and Ms. Eufemia Napalam of Alegria, Surigao del Norte
- Mr. Romar Cubelo and Arnold Canangcaan of Mainit, Surigao del Norte
- Ms. Flordela Galo of Kitcharao, Agusan del Norte
- Mr. Rolly Carsula of Jabonga, Agusan del Norte
- Ms. Zaida Badayos of Santiago, Agusan del Norte
- Mr. Pedrito Nalam and Eddie Dadios of Tubay, Agusan del Norte

Finally, we gratefully acknowledge the assistance of Mr. Rustan C. Eballe, Ms. Jeannette J. Samson, and Ms. Ruth D. Gaid as project staff during the Phase I of this research project.

## **TABLE OF CONTENTS**

|   | Page |
|---|------|
| Executive Summary   | iii  |
| Acknowledgement   | viii |
| I. INTRODUCTION   | 1    |
| II. METHODOLOGY   | 4    |
| III. RESULTS AND DISCUSSION   | 6    |
| 3.1 Aquatic Diversity and Fisheries of Lake Mainit and Kalinawan River        | 6    |
| 3.1.1 Aquatic Biodiversity  | 6    |
| 3.1.2 Profile of Lake and Riverine Fisheries                                  | 15   |
| 3.2 Population Biology and Stock Dynamics                                     | 24   |
| 3.2.1 Classification of Fishes of Lake Mainit                                 | 24   |
| 3.2.2 Biological Characteristics of Major Fish Stocks                         | 24   |
| 3.3 Socio-Economics, Institutional Arrangements, and Intervention<br>Programs | 33   |
| 3.3.1 Political jurisdiction and economy                                      | 33   |
| 3.3.2 Relevant Demographics & Economic Activities                             | 33   |
| 3.3.3 Economics of Lake Mainit Fisheries                                      | 36   |
| 3.3.4 Fisheries-Related Issues and Concerns                                   | 39   |
| 3.3.5 Intervention Programs   | 40   |
| IV. MANAGEMENT IPLICATIONS AND RECOMMENDATIONS                                | 42   |
| References  | 45   |
| Appendix  | 47   |

## List of Tables

| Table | Title  | Page    |  |  |  |
|-------|--|---------|--|--|--|
| 1     | Diversity of finfish caught from Lake Mainit and Kalinawan River   | 0       |  |  |  |
| 2     | (August 2007 to September 2008).<br>List of aquatic plants occurring in Lake Mainit and its outlet<br>Kalinawan River.         | 8<br>13 |  |  |  |
| 3     | Types and distribution of fishing gears in Lake Mainit and Kalinawan River.  | 16      |  |  |  |
| 4     | Estimated numbers of fishing gears used in Lake Mainit (2007-2008) based on ocular survey and interviews.                      | 20      |  |  |  |
| 5     | Summary profile on catch and fishing effort in Lake Mainit and Kalinawan river.  | 22      |  |  |  |
| 6     | Mean catch rates or efficiency of various fishing gears and methods used in Lake Mainit fishery.                               |         |  |  |  |
| 7     | Length –weight relationships and related statistics for the two gobies collected in Lake Mainit, Philippines.                  |         |  |  |  |
| 8     | Parameter estimates of population dynamics of the two common gobies of Lake Mainit.  |         |  |  |  |
| 9     | Length – weight relationship and other statistics for six other commercially important species from Lake Mainit.               |         |  |  |  |
| 10    | Income classification and population of the six municipalities around Lake Mainit and Kalinawan River as of 2000.              |         |  |  |  |
| 11    | Lakeshore and fishing populations in Lake Mainit municipalities.   | 35      |  |  |  |
| 12    | Derived estimates of gross sales and net income of fishers using different fishing gears during lean and peak fishing seasons. |         |  |  |  |
| 13    | Summary of fisheries-related issues and other problems and concerns in the municipalities around Lake Mainit.                  |         |  |  |  |
| 14    | Intervention programs and projects introduced in Lake Mainit communities.  | 41      |  |  |  |

## List of Figures

| Figure | Caption  | Page |
|--------|--|------|
| 1<br>2 | Map showing the location of Lake Mainit in northeastern Mindanao.<br>Bathymetric map of Lake Mainit in northern Mindanao                 | 1    |
| 2      | (Tumanda et al., 2004).  | 1    |
| 3<br>4 | Lake Mainit supports a thriving but vulnerable freshwater fishery.<br>A view of the placid Kalinawan River flowing from Lake Mainit into | 2    |
| 4      | Butuan Bay.  | 2    |
| 5      | Common finfish species of commercial value in Lake Mainit.   | 9    |
| 6      | Three species of freshwater goby found in Lake Mainit.   | 10   |
| 7      | Resource map of Lake Mainit showing distribution of major fish and crustacean resources.   | 11   |
| 8      | Distribution of mollusks in Lake Mainit.   | 12   |
| 9      | Aquatic plants of Lake Mainit and Kalinawan river.   | 14   |
| 10     | Distribution of major aquatic plants in Lake Mainit.   | 15   |
| 11     | Common riparian vegetation on the banks of Kalinawan River.  | 15   |
| 12     | Map of fishing gear distribution in Lake Mainit.   | 17   |
| 13     | Most common fish trap in the lake locally called bantak.   | 18   |
| 14     | Average monthly catch landed in six municipalities around Lake<br>Mainit and Kalinawan River from August 2007 to September 2008.         | 18   |
| 15     | Comparison of the monthly landed fish catch (kg) in the six municipalities around Lake Mainit and Kalinawan river.                       | 18   |
| 16     | Monthly landed fish catch in six monitoring sites around Lake Mainit.  | 21   |
| 17     | Relative abundance of the major finfish species in Lake Mainit and Kalinawan river from August 2007 to September 2008.                   | 21   |
| 18     | Relative contribution of major gear types in Lake Mainit and Kalinawan river fisheries.  | 22   |
| 19     | Comparison of catch rates of ten top fishing gears in Lake Mainit and Kalinawan River.   | 22   |
| 20     | Monthly profile of spawning male and female H. agilis caught by beach seine and gillnet in Lake Mainit.                                  | 26   |
| 21     | Proportion of mature to immature individuals of female H. agilis caught from Lake Mainit (August 2007-September 2008).                   | 26   |
| 22     | Growth curve of Hypseleotris agilis generated by FiSAT.  | 27   |
| 23     | Bimodal pattern of annual recruitment of H. agilis in Lake Mainit.   | 28   |

| Figure | Caption   | Page |
|--------|---|------|
| 24     | Monthly profile of spawning male and female G. giuris caught by<br>beach seine and gillnet from Lake Mainit for the period August 2007-   | •    |
|        | October 2008.   | 29   |
| 25     | Proportion of mature to immature individuals of female <i>G. giuris</i> caught from Lake Mainit (August 2007-October 2008).   | 29   |
| 26     | Growth curve of <i>G. giuris</i> generated by FiSAT using monthly length-frequency data   | 30   |
| 27     | Bimodal pattern of annual recruitment of G. giuris in Lake Mainit indicating unequal spawning pulses.   | 30   |
| 28     | Food habits of commercially important freshwater fishes from Lake Mainit.   | 32   |
| 29     | Dendrogram showing similarity in food habits of fishes from Lake Mainit.  | 32   |
| 30     | Profile of fisher population around Lake Mainit.  | 33   |
| 31     | A series of focus group discussions was conducted in the six<br>municipalities around Lake Mainit and Kalinawan River to obtain<br>relevant data on fishing effort and socio-economics of fishing | 55   |
|        | households.   | 34   |
| 32     | Primary and secondary sources of income of full time fishers.   | 35   |
| 33     | Primary and secondary sources of income of part-time fishers.   | 35   |
| 34     | Profile of fishing boats in the six municipalities around Lake Mainit.<br>Comparative distribution of average daily HH expenditures per   | 36   |
| 35     | municipality.   | 38   |
| 36     | Average monthly household expenses of fishers in Lake Mainit and Kalinawan River.   | 38   |
| 37     | Family-based (left) and mechanized (right) gold panning operations along Kalinawan River.   | 39   |
| 38     | Profile of local NGOs and POs in the six municipalities around Lake Mainit.   | 40   |
| 39     | Profile of institutions that have introduced intervention programs around Lake Mainit.  | 40   |
| 40     | Number of intervention activities per municipality.   | 42   |

#### **INTRODUCTION**

#### **Project Background**

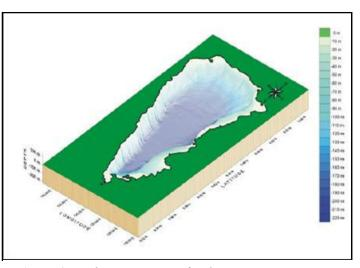
Lake Mainit is the fourth largest lake in the Philippines with a surface area of 17,060 hectares, a shoreline 62.1 km long, and a watershed area of 87,072 hectares (LMDA, 2005). Twenty-eight river tributaries flow into the lake from surrounding upland areas, while only one outlet river, the 29-km long Kalinawan River, drains into Butuan Bay through Jabonga, Agusan del Norte. Lake Mainit is a shared resource of the provinces of Agusan del Norte and Surigao del Norte in Northeastern Mindanao, bordered by eight municipalities that comprise the Lake Mainit Watershed (Fig. 1).



*Figure 1.* Map showing the location of Lake Mainit in northeastern Mindanao.

An ecological study of the lake (Tumanda, et al. 2004) has shown Lake Mainit to be oligotrophic with high transparency, sufficient nutrient supply to support high productivity, and well-oxygenated freshwater of excellent quality to supply domestic uses (EMB, 2003). In fact, its excellent water quality has earned its reputation as one of the cleanest lakes in the Philippines. The study also confirmed Lake Mainit to be the deepest lake in the country, with a mean depth of 128 m and a maximum depth of 223m (Fig. 2).

Lake Mainit supports a high diversity of aquatic fauna and a thriving freshwater fishery (Fig. 3), particularly commercially of important gobies and Nile tilapia (Galicia and Lopez, 2000). On the other hand, Lake Mainit also faces threats of overfishing and habitat degradation due to pollution from agriculture mining and and destructive fishing practices (LMDA, 2005). Fine-meshed nets, electric fishing, and the use of chemicals or poisons have reduced the aquatic biodiversity of the lake and Kalinawan River (Fig. 4).



*Figure 2. Bathymetric map of Lake Mainit in northern Mindanao (Tumanda et al., 2004).* 

Unsustainable aquaculture practices, such as introduction of exotic species into the lake, have also threatened a number of rare and endemic species of fish. The threat to the biodiversity of the lake and other freshwater ecosystems in Mindanao becomes even more critical with the promotion of new aquaculture projects, such as *Pangasius* culture, by the Bureau of Fisheries and Aquatic Resources, the Department of Trade and Industry, and private feed corporations.

#### **Rationale for a Sustainable Fisheries Management Program**

Lake Mainit has rich aquatic resources that can de developed to optimize the economic benefits to surrounding communities. A Lake Mainit NGO-PO Forum conducted in July 2005 had recognized that most NGO projects in the area are focused on agriculture and agro-forestry, with scant attention to management of lake fishery and other aquatic resources. The need to address the diverse management issues concerning the resource ecology of Lake Mainit was also given preferential last comprehensive attention. The assessment was done more than 25 years ago in 1980-81 (Pauly et al. 1990) which placed the annual total fisheries production of the lake at more than 15.000 tons. After more than two decades baselines have either shifted or changed, and species composition may have been altered.

The imperative to conduct a comprehensive assessment of the lake and riverine resources to produce an updated profile on diversity and production is governed by the strong desire of the Lake Mainit Development Alliance (LMDA) to invest in a sustainable fisheries management program for the lake and Kalinawan



*Figure 3.* Lake Mainit supports a thriving but vulnerable freshwater fishery.



*Figure 4. A view of the placid Kalinawan River flowing from Lake Mainit into Butuan Bay.* 

River. The results of this assessment will provide the scientific basis for formulating a comprehensive fisheries management plan for Lake Mainit that shall, in turn, be integrated into the Lake Mainit Development Agenda.

#### **Project Objectives**

The project ultimately aims to establish a comprehensive fisheries management program to sustain the fishery resources of Lake Mainit, promote equitable access and utilization, and improve quality of life of lakeshore communities through enhanced economic well-being. To achieve these long-term goals, the project aims to satisfy the following specific objectives:

- 1. To generate a comprehensive profile describing the status of the lake and riverine fisheries;
- 2. To provide an updated checklist of the aquatic biodiversity;
- 3. To provide an updated socio-economic profile of the municipalities bordering the lake;
- 4. To identify and evaluate the existing intervention programs in the area;
- 5. To determine critical related issues and problems and recommend alternative measures; and
- 6. To integrate these information into a holistic, implementable program in sustainable fisheries management.

#### **Review of Existing Literature**

Freshwater resources such as lakes, rivers, streams, reservoirs, ponds, marshes and swamps are scattered over the major islands in the Philippines. These inland waters are home to a number of native as well as introduced freshwater fish species (Conlu, 1986). Freshwater resources account for about 41% of the 22,000 living species of fish estimated by Cohen (1970 cited by Moyle and Cech, 1982). With such rich resource attributes, the freshwater habitats of the Philippines are considered economically important but threatened fishery systems.

A limnological survey of Lake Mainit was conducted in 1971 by Lewis (1973) who published the first bathymetric map of Lake Mainit, although Woltereck (1941 as cited by Lewis, 1973) provided the earliest record of depth measurement at one site of the lake at 167m. Limited data on the physical properties of the lake were published by Gracia (1981) and Balayut (1983).

There is very limited information on the fisheries of Lake Mainit; most studies were conducted more than 50 years ago (Manacop,1937; Gracia, et al. 1962). Pauly et al. (1990) reported that the annual catch of Lake Mainit in 1980-81 from major gears amounted to 15,108 tons. Accordingly, migratory fish that traversed Kalinawan River comprised most of the catch, since annual catch from Jabonga, lying close to the river, alone was estimated at 12,900 tons. Galicia & Lopez (2000) estimated the annual catch of two indigenous gobies, *Pijanga* (*Glossogobius giuris*) and *Bugwan* (*Hypseleotris agilis*), in the municipality of Mainit at 225.857 tons landed by beach seine (*baling*) alone in 1997-98. Galicia and Lopez (2000) also studied the biology and population dynamics of the two gobies, and reported an estimate of asymptotic length ( $L_{\infty}$ ) of 29.03cm for *G. giuris* and 20.21cm for *H. agilis*. A study on diversity of molluscan fauna in the lake was conducted by Abrea (2003).

#### **II. METHODOLOGY**

The comprehensive fisheries resource assessment project is part of a three-year Sustainable Fisheries Management program for Lake Mainit. The fisheries assessment covers the four lakeshore municipalities of Mainit and Allegria in Surigao del Norte; Kitcharao and Jabonga in Agusan del Norte; and the municipalities of Santiago, and Tubay (Agusan del Norte) along Kalinawan River, covering a total of 31 lakeshore and riverside barangays. A Rapid Resource Assessment (Phase I) was conducted between July and October, 2007 while the Comprehensive Resource Assessment (Phase II) covers the period November 2007-October 2008 and has the following sub-components:

- 1) Aquatic Diversity and Assessment of Lake and Riverine Fisheries;
- 2) Population Biology and Stock Dynamics; and
- 3) Socio-Economic Profiling and Intervention Programs

#### 2.1 Aquatic Diversity and Assessment of Lake and Riverine Fisheries

#### **Data Collection**

Monitoring of fish catch and effort from different sampling sites in six municipalities around the lake was made monthly from August 2007 to September 2008 with the assistance of local research partners (LRPs) assigned to each municipality. Relevant fisheries information from each fisher was recorded on standard data sheets for a minimum of 15 days each month, specifically on the following:

- Gear and boat type used and number of units
- Kinds of fish caught
- Volume or weight of fish (kg)
- Number of hours fishing (including travel time)
- Location of fishing ground/area

The species composition of landed catch was determined by gear type to show the diversity of fisheries resources in the lake and river, and of catches of various gear types. Maps showing the distribution of fishing gears and major fish and invertebrate resources were also generated and have been validated with fishers around the lake in a validation workshop on January 22, 2008. Voucher specimens of different plant species, fish, and invertebrates were collected during the survey. Rare species reportedly present in the area, but without voucher specimens, were also listed and noted. Photographs were taken of different species of flora and fauna, while different gear types were photographed, described, and their measurements obtained.

#### Analysis of Fisheries Data

Data gathered from daily monitoring of lake and riverine fisheries were analyzed to obtain estimates of important parameters that would describe the present state of fisheries in Lake Mainit, such as total fishing effort, total annual fish production, and catch rates or CPUE. Comparison of recorded catches and CPUE was made among types of fishing gear

and boat or vessels, and among municipalities. A map showing the area of operation of fishing gears was also generated to show the effort distribution within the lake.

Estimates of total annual catch of all species of finfish, crustaceans, and other invertebrates exploited by different gear types were determined from landed catch. In order to account for unrecorded catches from other landing areas within the lake and Kalinawan River, the total recorded catch was multiplied by a raising factor to obtain the total amount of landed catch, thus:

#### Total Catch Landed = Total Recorded Catch x NT/nt

where N is the total number of landing areas in the lake, T is the total number of fishing days per month, n is the number of landing centers monitored and t is the number of sampling days per month.

Catch-per-unit-effort, also called catch rate, is a useful measure to describe the economic viability of a fishing operation and was calculated from data on landed catches. To avoid confusion, the term CPUE is used here to denote the amount of catch landed by a fisher from a single operation and is expressed as kg/fisher/day. The term catch rate is used to describe the efficiency of each gear type and is expressed as kg/gear unit/day. Another useful measure in comparing the catching efficiency of gears is by dividing the daily catch rate by the fishing duration (number of hours) of each gear or kg/gear unit/hour. CPUE values were compared among different monitoring sites, while catch rates were compared among gear types in order to show the differential efficiency of various gears. Catch rates allow one to evaluate the technological efficiency of different gear types involved in the fishery of Lake Mainit and its associated river ecosystem as a basis for management measures.

The species composition of landed catch was determined by gear type. This is to show the diversity of fisheries resources in the lake and river, and the relative proportion of catches of various gear types. A resource map showing the distribution of major fish and invertebrate resources was also generated.

#### 2.2 Fish Population Biology and Stock Dynamics

#### **Collection of Biological Parameters**

Data on body length, weight, sexual maturity, and other biological parameters of major fishery resources were gathered each month. Detailed analysis was focused on two species of gobies, *Glossogobius giuris*, known as "Pijanga" and *Hypseleotris agilis*, known as "Bugwan", whose population dynamics and fishery were studied in the late 1990s by Galicia and Lopez (2000). Whenever possible, at least 100 individuals of each species were sampled from catches of gillnet (*pukot*) and beach seine (*baling*) in the lakeshore municipalities of Mainit, Alegria, Jabonga, and Kitcharao each month within a three-day period. Biological parameters such as size ranges, sex ratios, and maturity stages were determined from monthly data. Gonadal maturity was determined based on a modified 5-point classification scale (immature, maturing, mature, gravid (spawning) and spent (resting). Monthly biological data are important in the analysis of length-weight relationships and population dynamics of commercially important stocks that can help in formulating fisheries management measures.

Correlations between growth in length and in weight of major species of fish was made using the exponential relationship (Pauly, 1984):

$$W = a L^b$$

where W is the total fresh weight (g) of each fish, L is the total length (cm), and a & b are calculated parameters of a linear regression (a is the intercept and b is the slope). Male to female ratios were also determined from monthly samples while sexual maturity was expressed as the proportion of mature to immature male and female specimens.

Monthly length-frequency data were used in the analysis of population dynamics of the two major species of goby, namely, *G. giuris* and *H. agilis*, performed using the online version (ver. 1.2.0.2) of a fisheries computer software called FiSAT or FAO-ICLARM Stock Assessment Tools (Gayanilo, *et al.*, 1992). This software includes routines that obtain approximate values of growth, mortality, and recruitment parameters following popular fish stock assessment models (Pauly, 1984; Sparre and Venema, 1992). These parameters, in turn, are used as input to predictive models to determine the exploitation levels of major fish stocks in the lake.

#### 2.3 Socio-Economic Profiling, Institutional Arrangements and Intervention Programs

A socio-economic profile of the fishing communities around Lake Mainit was obtained primarily based on output of a series of focus group discussions conducted under a Participatory Resource Appraisal (PRA) in the six municipalities surrounding Lake Mainit. Information from the FGDs was supplemented in Phase II with information from the provincial and municipal profiles, key informant interviews (KII), validation through walk-through or ocular surveys, and interviews of fishing households in 24 barangays around the lake and Kalinawan River. Data on municipal ordinances related to fisheries and environmental management were also obtained from municipal profiles and reports provided by LGU offices. A survey of intervention programs implemented by government, non-government and people's organizations and their impacts on the social and economic well-being of lakeshore communities was also made.

#### **III. RESULTS AND DISCUSSION**

#### 3.1 Aquatic Diversity and Fisheries of Lake Mainit and Kalinawan River

#### 3.1.1 Aquatic Biodiversity

#### Finfish Resources

A total of 41 species of finfish belonging to 21 families were identified in Lake Mainit and Kalinawan River based on collected samples during the survey (Table 1). This number exceeded the 37 species reported by Pauly et al. (1990), which indicates that more species are now found in the lake. On the other hand, 13 species listed in Pauly et al. (1990) are not reported in the present study. Notably absent from the current list is the tarpon *Megalops cyprinoids* ("bulan-bulan"), the Hawaiian ten-pounder *Elops hawaiiensis*, and the spotted grunt *Pomadasys hasta*. Pauly et al. (1990) also listed five species of gourami whereas only one species is reported in the present study, although Lake Mainit fishers alleged that at least three kinds of gourami still occur in the lake albeit rarely encountered. At least four more fish species remain unidentified as no voucher specimens were collected (Table 1). This difference in species diversity across time could be attributed to a number of factors. Some species may have become locally extinct due to overfishing or the increased prominence of introduced or exotic species (such as tilapia, carp, and catfish). Conversely, the apparent increase in species diversity of fish in Lake Mainit could be due to the migratory nature of many species that follow different temporal patterns. It is also possible that some of these migratory species were not recorded in the various sources that Pauly et al. (1990) compiled.

Of the 41 species found in the Lake, at least 14 species (34%) are freshwater fish and the rest (66%) are noted to be marine fish that enter freshwater bodies seasonally, usually to spawn. Many of the marine species in the list are caught in Kalinawan River where the monitoring stations of Santiago and Tubay, Agusan del Norte are located. Many of these fishes have wide habitat ranges where they inhabit coastal lakes, rivers, estuaries, lagoons, and creeks. The marine species *Mugil cephalus* or mullet (family Mugilidae) also breeds in freshwater areas. Figure 5 shows pictures of common finfish resources found in Lake Mainit.

Majority of these fishes were caught at mature stages except for *Therapon jarbua* (family Theraponidae) where many juveniles or young stages were caught by various gears. Young stages of *T. jarbua* and young adults of *Valamugil cunnesius* are known to enter freshwater ecosystems (Conlu 1982). Small glassfish (*Ambassis spp.*), locally known as *ibis*, are either estuarine or freshwater. Fish families such as Clariidae, Lutjanidae, and Carangidae are represented in the catches from Kalinawan River. At least four freshwater species, namely, *Oreochromis nilotica* (Nile tilapia), *O. mossambica* (Mossambique tilapia), *Cyprinus carpio* (common carp), and *Clarias batrachus* (Thai catfish) are introduced fishes in the Lake that have successfully established their populations and are now part of the dominant groups. The list of fishes compiled by Pauly et al. (1990) from various sources indicated that at least 24 species were either marine or migratory, entering freshwater at certain times of the year or their life cycle.

The gobies *Glossogobius giuris*, locally called *pijanga* (or *pedianga*) and *Hypseleotris agilis* (*bugwan*) are the most popular species, reported to be the most abundantly caught fish in the 1980-81 assessment of Pauly et al. (1990) and the 1997-98 study of Galicia and Lopez (2000). These gobies are considered by fishers in Lake Mainit as native or indigenous, although Pauly et al. (1990) reported that they may be marine species entering the freshwater ecosystem of the lake. Not reported in past studies is another species of goby, *Glossogobius celebius*, that is caught from Lake Mainit at much lower abundance than the two more common gobies, but has a larger body size (Fig. 6).

| Family               | Species Name              | Local Name            | Common Name           |
|----------------------|---------------------------|-----------------------|-----------------------|
| 1 Anabantidae        | Anabas testudineus        | Puyo; Bakang          | Gourami               |
| 2 Anguillidae        | Anguilla marmorata        | Kasili                | Eel                   |
| 3 Carangidae         | Caranx sp 1               | Langub                | Trevally              |
| 4 Carangidae         | Caranx sp 2               | Bogok                 | Caranx                |
| 5 Carangidae         | Ulua mentalis             | Samin-samin           | Caranx                |
| 6 Centropomidae      | Lates calcarifer          | Laya                  | Giant sea perch       |
| 7 Chandidae          | Ambassis sp 1             | Ibis                  | Glassfish             |
| 8 Chandidae          | Ambassis sp 2             | Ibis                  | Glassfish             |
| 9 Chandidae          | Ambassis commersonii      | Ibis pangan           | Glassfish             |
| 10 Channidae         | Channa striata            | Haluan                | Chevron snakehead     |
| 11 Chanidae          | Chanos chanos             | Bangus                | Milkfish              |
| 12 Cichlidae         | Oreochromis nilotica      | Tilapia               | Nile Tilapia          |
| 13 Cichlidae         | Oreochromis mossambica    | Lipunan               | Mosambique Tilapia    |
| 14 Clariidae         | Clarias batrachus         | Bangkok               | Thai catfish          |
| 15 Clariidae         | Clarias sp                | Agok-ok; Pantat; Hito | Native catfish        |
| 16 Cyprinidae        | Cyprinus carpio           | Carpa                 | Common carp           |
| 17 Cyprinidae        | Puntius binotatus         | Gabot                 | Spotted barb          |
| 18 Engraulidae       | Engraulis sp              | Mole                  | Anchovy               |
| 19 Eleotridae        | Hypseleotris agilis       | Bugwan                | Goby                  |
| 20 Gerridae          | Gerres filamentosus       | Latab                 | Spotted mojarras      |
| 21 Gobiidae          | Glossogobius giuris       | Pijanga; Pedianga     | White goby            |
| 22 Gobiidae          | Glossogobius celebius     | Pijanga; Pedianga     | Goby                  |
| 23 Gobiidae          | Glossogobius sp.          | Bul-a                 | Goby                  |
| 24Gobiidae           | Ophiocara aporos          | Durod                 | Snakehead gudgeon     |
| 25 Hemiramphidae     | Hemiramphus sp            | Suloy-suloy           | Halfbeak              |
| 26 Leiognathidae     | Leiognathus equulus       | Mawalay; Sap-sap      | Common slipmouth      |
| 27 Leiognathidae     | Leiognathus sp            | Pot-pot               | Slipmouth             |
| 28 Lutjanidae        | Lutjanus argentimaculatus | Gingaw                | Red snapper           |
| 29 Lutjanidae        | Lutjanus sebae            | Bilbigan              | Emperor red snapper   |
| 30 Lutjanidae        | Lutjanus sp               | Aha-an                | Snapper               |
| 31 Mugilidae         | Mugil cephalus            | Banak; Balanak        | Flathead mullet       |
| 32 Mugilidae         | Valamugil cunnessius      | Gisaw                 | Long-arm mullet       |
| 33 Mugilidae         | Mugil sp                  | Lampohon              | Mullet                |
| 34 Mullidae          | Upeneus sp                | Bod-bod/salmoyete     | Goatfish              |
| 35 Phallostethidae   | Neosthetus thessa         | Bolinao               | Priapium fish         |
| 36 Scatophagidae     | Scatophagus argus         | Kikilo                | Spotted scat          |
| 37 Siganidae         | Siganus punctatus         | Buras                 | Rabbit fish           |
| 38 Siganidae         | Siganus sp                | Danggit               | Rabbit fish           |
| 39 Sillaginidae      | Sillago sihama            | Aso-os                | Common whiting        |
| 40 Theraponidae      | Therapon jarbua           | Bugaong               | Convex-lined therapon |
| 41 Theraponidae      | Mesopristis cancellatus   | Pigok                 | Cross-barred grunt    |
| Unidentified Finfish | 1                         | 8~                    | our ou Brunt          |
| e i milji            |                           | Bakoko                | Unidentified          |
|                      |                           | Bungusan              | Unidentified          |
|                      |                           | Subok                 | Unidentified          |
|                      |                           | Anga; Bunog           | Unidentified          |

Table 1: Diversity of finfish caught from Lake Mainit and Kalinawan River (August 2007 to September 2008).



B) Hypseleotris agilis C) Oreochromis nilotica D) Cyprinus carpio E) Channa striata F) Valamugil cunnessius G) Anguilla sp. H) Neostethus thessa.

The eel *Anguilla sp.* (*kasili*) used to be caught in great abundance in the 1970s, allegedly exceeding 100 kg per fishing operation but recent reports from fishers around the Lake suggest that this species has become a rare commodity. The rapid decline in the population of this high-valued finfish is largely attributed to the operation of a specialized bamboo trap called *palaksuhan* set across Kalinawan River during the migration runs of the eel toward Butuan Bay. Aside from its dwindling numbers, the average size of eel caught at present is also reportedly smaller than in past decades. A species of anchovy, locally called *bolinao*, is identified by recent taxonomic references as *Neostethus thessa* (FishBase 2007) and is caught in moderate abundance in the lake. Figure 7 shows the distribution of major kinds of fish around the lake, with the higher diversity found on the northeastern side (Mainit to Kitcharao).




Figure 6. Three species of freshwater goby found in Lake Mainit differ in their adult size: G. giuris has a Lmax = 30.5cm; G. celebius has Lmax = 33.5cm; and H. agilis has Lmax = 18.0cm.

#### **Aquatic Invertebrates**

At least ten major groups of aquatic invertebrates are found around Lake Mainit which are composed of bivalves, gastropods, crabs, and shrimps. The most common bivalve is of the genus *Corbicula* (Family Corbiculidae) locally called *kabibi* which probably consists of two or more species. Abrea (2003) identified *Corbicula manilensis* and four other unknown species along the littoral zone of Mainit and Kitcharao. These bivalves are commonly found along the littoral zones of Tagbuyawan, San Pablo, San Roque, Mainit, Jabongga, and as far as Habungon and La Paz along the midsection of Kalinawan River (Fig. 8). Also found in moderate abundance is the Taiwan shell, *Anodontia* (Cristaria) *woodiana* (Family Unionidae), an introduced species occurring along San Pablo, San Roque, Mainit, Jabongga, and La Paz.

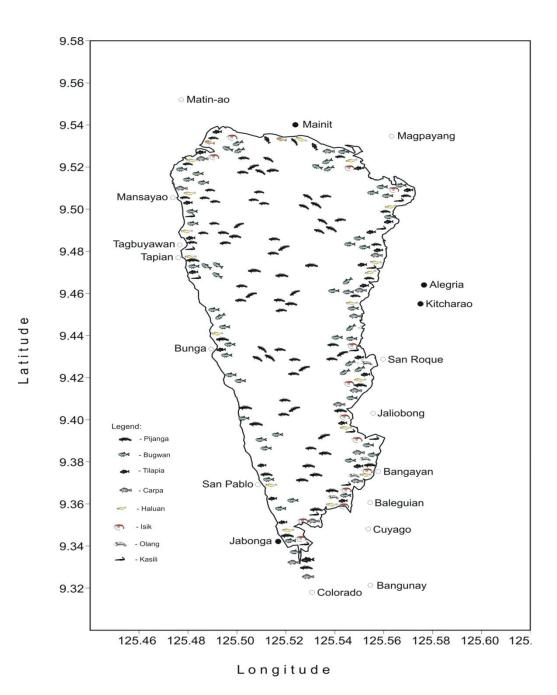
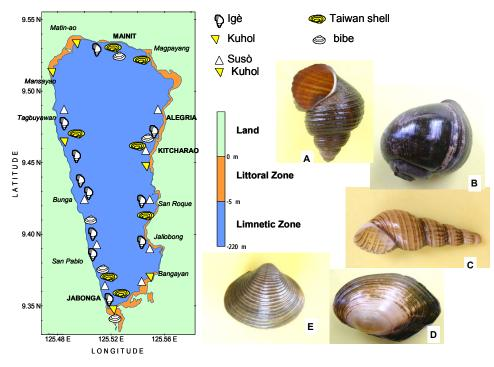


Figure 7. Resource map of Lake Mainit showing distribution of major fish and crustacean resources.

#### Aquatic plants

A total of fifteen (15) species of freshwater flora classified into six submersed, three emergent, and six floating plants were identified in Lake Mainit and Kalinawan River (Table 2; Fig. 9). Preliminary identification of collected voucher specimens was made based on Winterton & Shcer (2007) and a poster published by PCAMRD. All submersed plants form

extensive underwater meadows with the exception of *Ottelia alismoides*. A common aquatic plant in the lake, *Vallisneria* sp., locally called *lusay* and is similar to the marine eelgrass, is found growing along clear shoreline waters together with *Hydrilla verticillata*, *Najas graminea* and *Ceratophyllum* sp. Known locally as *dugman*, *Hydrilla* tends to grow quite extensively in monospecific mats with an average percent cover of 86%, particularly in the municipality of Jabonga along the mouth of Kalinawan river and north of Alegria toward the municipality of Mainit. *Hydrilla* has been reported to be a noxious plant in Washington Bay (Winterton & Shcer, 2007), its ability to form extensive mats making the bottom anoxic. Since *dugman* is a very fast growing plant it can compete for space with other plant species in the lake, and may reduce oxygen in relatively stagnant lake waters. In Lake Mainit, however, fishers claim that these *dugman* beds provide habitat for fish species and is considered an important fishing area for *tilapia, pijanga,* and invertebrates.



**Figure 8.** Distribution of mollusks in Lake Mainit. A. *Viviparia angularis (ige)* B. *Pomacea canaliculata (kuhol)* C. *Melania* sp (*suso*). D. *Anodontia woodiana* (Taiwan shell) and E. *Corbicula* sp. (*bibe*).

Among the emergent plants, *Nelumbo nucifera* locally known as *pagusè* occurs in wide patches with an estimated total area of 11.26 hectares within the lake (Fig. 10). The largest *pagusè* bed was recorded in Barangay Mayag (5.2 ha) of the municipality of Mainit, followed by Tagbayawan (2.7 ha) in Alegria. Several small patches (less than a hectare) of *pagusè* are observed in Jabonga and San Roque. Fruits of *pagusè* are harvested mostly by children and are eaten or sold in bundles for P0.50 each.

|                                | Local Name           | Common Name                          |
|--------------------------------|----------------------|--------------------------------------|
| Submersed Plants               |                      |                                      |
| Ceratophyllum sp.              | none                 | Coontail, hornwoot                   |
| Hydrilla verticillata          | Dugman               | Hydrilla                             |
| Najas graminea                 | none                 | Water nymph                          |
| Ottelia alismoides             | none                 | Duck lettuce                         |
| Vallisneria sp.1               | Lusay                | Eel grass, tape grass                |
| Vallisneria sp.2(rosette type) | Lusay                | Eel grass                            |
| Unidentified species           | none                 |                                      |
| Floating & Emergent plants     |                      |                                      |
| Azolla pinnata                 | none                 | Pond fern                            |
| Echornia crassipes             | Water lily           | Water hyacinth                       |
| Ipomea aquatica                | Tangkong             | Kangkong, water spinach,             |
| Ludwigia adscendes             | none                 | -                                    |
| Nelumbo nucifera               | Paguse               | Sacred lotus, lotus lily             |
| Neptunia oleracea              | Kupo-kupo, hibi-hibi | Small-leaf sensitive plant, Neptunia |
| <i>Nymphaea</i> sp.1           | Red lotus            | Red lotus                            |
| <i>Nymphaea</i> sp.2           | White Lotus          | -                                    |
| Pistia stratiotes              | none                 | Water lettuce                        |

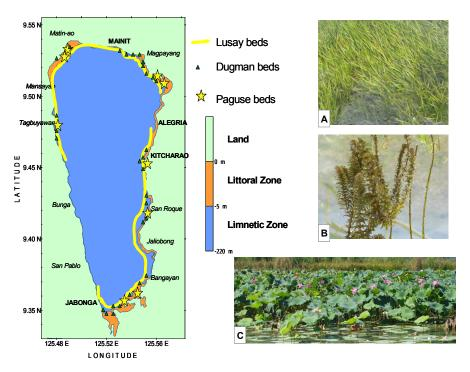
Table 2. List of aquatic plants occurring in Lake Mainit and its outlet Kalinawan River.

The water lily or hyacinth (*Echornia crassipes*) is a floating plant common along the shoreline and all throughout Lake Mainit, and cover almost the whole stretch of the Kalinawan river bank. In some areas, bamboo poles are provided to collect the water hyacinths, turning them into fish shelter and fishing areas for the local community. During the flood season or "guob" (November to February) resulting from high rainfall, faster downstream current pushes dense growth of the plant into the Kalinawan River, making the river impassable. The piling up of this plant in the shallow parts of the river often causes backflow, thus, raising the water level of the lake significantly.

Usually found on the periphery of the dense water lily spread is the red stem kangkong, *Ipomea sp.* A number of floating plants such as the *Neptunia* sp. locally known as "*kupo-kupo*" or "*hibi-hibi*" occur in small patches along the upper part of Kalinawan river. Downstream of Kalinawan River the bottom is primarily sandy-muddy. Submerged plants are conspicuously absent, except for filamentous green algae which are used as baits for pole fishing of tilapia. Approximately 3 km from the river mouth, a small patch of duck lettuce, *Ottelia alismoides,* was noted growing on muddy substrates with cover ranging from 15% to 80%. Aquatic plants along the river bank of Kalinawan river (Fig. 11) comprise at least six species which were identified based on their local names, namely: *Tigbao, Ayaganay, Dawpang, Moti-moti, Tamok,* and *Makahiya*.



B) coontail or hornwoot C) duck lettuce D) eel grass or tape grass E) eel grass rosette type F) Hydrilla G) lotus lily or *paguse* H) red lotus I) water hyacinth J) water lettuce K) pond fern L) kangkong or water spinach M) Neptunia or small-leaf sensitive plant N) unidentified.



**Figure 10**. Distribution of major aquatic plants in Lake Mainit: A) *Vallisneria* sp or *lusay*, B) *Hydrilla verticillata* or *dugman*, and C) *Nelumbu nucifera* or *paguse*.

## **4.1.2 Profile of Lake and Riverine Fisheries**

#### **Fishing Gears**

A total of seven major fishing gear groups were documented as follows: seines, impounding nets, mobile impounding nets, gillnets, traps and pots, hook and line, and simple hand implements (Table 3). Figure 12 shows the distribution of the major fishing gears used in Lake Mainit and Kalinawan River (see Appendix 1 for detailed descriptions). These gears, with the exception of fish corrals, crab traps, fish traps, gillnets and hook and line,



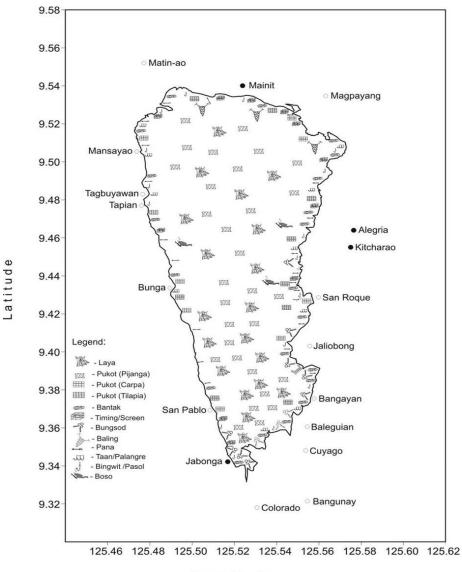
*Figure 11.* Common riparian vegetation on the banks of Kalinawan River.

are active, *i.e.* those that capture fish and invertebrates by active pursuit or gear movement. Many gear types have several variants or modifications, leading to a higher number of gear types operating in the lake and Kalinawan River. Numerous modifications of the set gillnet are operated for specific target fish species, such as *pijanga*, carp, and tilapia. Although banned in most municipalities, beach seine or "*baling*" is operated in the northern part of the lake, while "*boso*" or diving with compressor still occurs in the midsection of Lake Mainit, operated by fishers from Kitcharao.

| Gear                     | twpos              | <b>.</b>     | <u>a</u>     | arao         | ıga          | ago          |              |
|--------------------------|--------------------|--------------|--------------|--------------|--------------|--------------|--------------|
| English Name             | Local Name         | Mainit       | Alegria      | Kitcharao    | Jabonga      | Santiago     | Tubay        |
| Seines                   |                    |              | -            |              | ,            |              | <u> </u>     |
| Beach seine              | Baling, sinsin     | $\checkmark$ |              |              |              |              | $\checkmark$ |
| Impounding Nets          |                    |              |              |              |              |              |              |
| Barrier net              | Panira/lambat      |              |              |              |              | $\checkmark$ |              |
| Fish corral              | Bungsod            |              |              | $\checkmark$ | $\checkmark$ | $\checkmark$ |              |
| Mobile Impounding Ne     | ts                 |              |              |              |              |              |              |
| Cast net                 | Laya, paapong      | $\checkmark$ | $\checkmark$ | $\checkmark$ | $\checkmark$ | $\checkmark$ | $\checkmark$ |
| Gill Nets                |                    |              |              |              |              |              |              |
| Set gill net             | Pante-taan         |              |              |              |              |              |              |
| 2 cm mesh (goby)         | Pukot pang-pijanga | $\checkmark$ | $\checkmark$ | $\checkmark$ | $\checkmark$ |              |              |
| 3.2 cm mesh (gourami)    | Pukot pang-gurami  |              |              |              |              | $\checkmark$ |              |
| 6 cm mesh (tilapia)      | Pukot pang-tilapia | $\checkmark$ | $\checkmark$ | $\checkmark$ | $\checkmark$ | $\checkmark$ |              |
| 15 cm mesh (carp)        | Pukot pang-carpa   | $\checkmark$ | $\checkmark$ | $\checkmark$ | $\checkmark$ |              |              |
| Drift gill net           | Paanod, pante-anod |              |              |              |              |              | $\checkmark$ |
| Traps/Pots               | -                  |              |              |              |              |              |              |
| Fish/Crab trap           | Bantak             | $\checkmark$ |              | $\checkmark$ | $\checkmark$ |              |              |
| Fish trap                | Timing, screen     | $\checkmark$ | $\checkmark$ | $\checkmark$ | $\checkmark$ | $\checkmark$ |              |
| Modified river fish trap | Palaksuhan         |              |              |              |              | $\checkmark$ |              |
| Hook and Line            |                    |              |              |              |              |              |              |
| Simple hook & line       | Bingwit/Pasol      |              |              | $\checkmark$ | $\checkmark$ |              | $\checkmark$ |
| Multiple handline        | Buldos, bundak     |              |              | $\checkmark$ |              |              |              |
| Bottom set longline      | Taan, palangre     | $\checkmark$ | $\checkmark$ | $\checkmark$ | $\checkmark$ |              |              |
| Hand Instruments         |                    |              |              |              |              |              |              |
| Spear                    | Pana               | $\checkmark$ | $\checkmark$ | $\checkmark$ | $\checkmark$ | $\checkmark$ | $\checkmark$ |
| Harpoon                  | Sapang             |              |              | $\checkmark$ |              |              |              |
| Scoop net                | Sarap              | $\checkmark$ |              | $\checkmark$ |              |              |              |

Table 3. Types and distribution of fishing gears in Lake Mainit and Kalinawan river.

An inventory of fishing gears around Lake Mainit shows that there are 1,690 units belonging to 19 types involved in lake and river fisheries (Table 4). These are classified as seines, impounding nets, mobile impounding nets, gillnets, traps and pots, hook and line, and simple hand implements. Most of the gears, with the exception of fish corrals, crab and fish traps, gillnets and hook and line, are active, *i.e.* those that capture fish and invertebrates by active pursuit or gear movement.



Longitude

Figure 12. Map of fishing gear distribution in Lake Mainit.

Fish trap or *bantak* (Fig. 13), is the most dominant gear type used the lake, accounting for at least 74.3% in terms of number (Table 4). This trap is either made of plastic or bamboo cylinders, the latter wrapped by either wire or plastic mesh. Most of these traps are operated in Kitcharao and Jabonga, and one fisher can use from 100-400 units for every fishing operation. Other numerically important gears are the fish corral or "*bungsod*" (5.7%) and bamboo fish trap or "*timing*" (5.3%). Spear is commonly used by fishers in all stations, while at least one fisher use a special spear or harpoon called *sapang*. The bottom or midwater-set gillnet is also common in all stations except Tubay.

#### Landed Fish Catch

The total fish catch of the Lake and Kalinawan River recorded from August 2007 to September 2008 is estimated at 274.15 tons, based on landed fish catch data in 28 out of 32 major and minor landing areas around Lake Mainit. The lake fishery stations Mainit, Alegria, represented by Kitcharao and Jabonga accounted for 93.5% (256.32 tons) of the total catch, while the Kalinawan river represented by Santiago and Tubay contributed only 6.5% (17.82 tons) of total landed catch (Fig. 14-15). Extrapolating our estimates based on 14 monitoring months and 28 monitored landing areas yields an estimated 620.0 tons of fish caught for a one year period (see Appendix 2). Our present value is just about



*Figure 13. Most common fish trap in the lake locally called bantak.* 

4.1% of the total annual catch of 15,108 tons reported in 1980-81 by Pauly et al. (1990), clearly indicating that fish production from the Lake and Kalinawan River had severely depleted over a period of more than two decades.

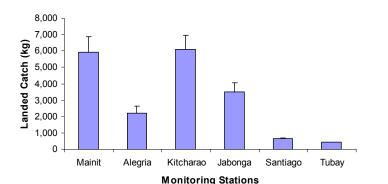
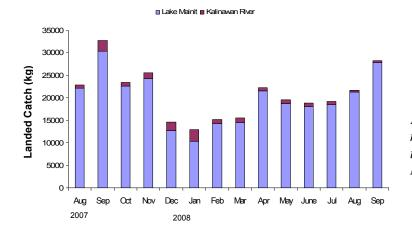


Figure 14. Average monthly catch landed in six municipalities around Lake Mainit and Kalinawan River from August 2007 to September 2008. Error bars are standard errors of n=14 months.



**Figure 15.** Comparison of the monthly landed fish catch (kg) in the six municipalities around Lake Mainit and Kalinawan river.

Among the monitored stations, Kitcharao contributed the highest fish catch accounting for 31.7% of total landed catch from the lake, followed by the municipalities of Mainit (30.3%), Jabonga (19.9%) and Alegria (11.6%). Kalinawan river represented by Santiago and Tubay had low fish catch contributing about 6.5% of total fish catch landed, however, Tubay had the most number of species recorded with 27 species caught by various gears. Figure 16 shows the monthly catch profile of the six monitoring sites (see Appendix 3-4 for landed catch data). Most of the species reported are marine species caught near the mouth of Kalinawan River draining into Butuan Bay. Landed catch in Kitcharao comprise 22 species, while the lowest number of 12 species comprise the landed catch in Alegria.

Based on recorded catches, the most abundantly caught fish in the six municipalities around Lake Mainit is the white goby *pijanga*, accounting for more than half the total landed catch between August 2007 and September 2008 (Fig. 17). This result seems to contradict common observations and local perception that *pijanga* is already a diminishing resource in the lake. Local research partners and fishers around Lake Mainit, however, have validated this result by noting that much of the *pijanga* catch is being exported to Butuan City and other neighboring towns. This would explain why *pijanga* is not commonly encountered in the local markets around the lake, but would reinforce the importance of this goby to the local economy of Lake Mainit.

Data from landed fish catch also showed that Lake Mainit and Kalinawan River have distinct fishery resource profiles (Fig. 17). *Pijanga* contributes more than half (51.4%) of the total fish catch from the lake followed by the *tilapia* (17.7%), *luyab* (10.5%) and *Carp* (5.5%). In Kalinawan river, the mullet locally known as *lampohon* is the dominant catch (38.9%) from the river, followed by tilapia (18.8%), *carpa* (13.8%) and *haluan* (13.2%).

*Fishing Effort, CPUE and Gear Efficiency* The estimated number of fishing boats operating in the lake and Kalinawan River range between 1,000 (based on LRP inventory) to more than 2,700 (based on FGD data), where at least 70% are non-motorized boats with or without outrigger.

The fishing gear with the largest contribution to fish production in all municipalities is the set gillnet (*pukot*) which accounted for 41% of landed catch from the lake and 33% from Kalinawan River (Fig. 18). *Baling* (20%) and *laya* (16%) also landed larger catches compared to other fishing gears in the Lake. Catches of *pana, bantak and timing* contribute only a small percentage to the total capture fisheries production from the lake. Another major gear with large recorded catches (30%) in Kalinawan River is drift gillnet, locally called *pante-anod*. This gear is operated only by fishers in Tubay near the mouth of Kalinawan River and its catch probably includes marine fishes from Butuan Bay.

Data on landed fish catch, fishing effort and CPUE are shown in Table 5. On an average day, Mainit has the most number of fishers (53 fishers/day), followed by Kitcharao (38 fishers/day) while Santiago has the fewest fishers (10). Estimated catch per unit effort (CPUE) is, however, highest in Jabonga (10.37 kg/fishers/day), followed by Kitcharao (7.08kg/fisher/day). The lowest CPUE so far recorded is 1.16 kg/fisher/day in Tubay. The average CPUE across landing sites and gear types is 5.47 kg/fisher/day.

| English Names              | Local Names           | Number of Units | Relative<br>Abundance (%) |
|----------------------------|-----------------------|-----------------|---------------------------|
| Seines                     |                       |                 |                           |
| Beach seine                | Baling                | 8               | 0.47                      |
| Modified beach seine       | Sin-sin               | 1               | 0.06                      |
| Impounding Nets            |                       |                 |                           |
| Barrier net                | Panira/lambat         | 1               | 0.06                      |
| Fish corral                | Bungsod               | 96              | 5.68                      |
| Mobile Impounding Nets     | -                     |                 |                           |
| Cast net                   | Laya, paapong         | 56              | 3.31                      |
| Set Gill Nets (Mid/Bottom) |                       |                 |                           |
| Set gillnet modifications  | Pante or pukot taan   |                 |                           |
| 2 cm mesh (goby)           | Pukot pang-pijanga    | 52              | 3.08                      |
| 3.2 cm mesh (gourami)      | Pukot pang-gourami    | 2               | 0.12                      |
| 6 cm mesh (tilapia)        | Pukot pang-tilapia    | 10              | 0.59                      |
| 15 cm mesh (carp)          | Pukot pang-carpa      | 21              | 1.24                      |
| Drift gill net             | Pukot or pante paanod | 4               | 0.24                      |
| Traps/Pots                 |                       |                 |                           |
| Crab trap                  | Bantak                | 1255            | 74.26                     |
| Fish trap                  | Timing                | 90              | 5.33                      |
| Modified river fish trap   | Palaksuhan            | 2               | 0.12                      |
| Hook and Line              |                       |                 |                           |
| Simple hook & line         | Bingwit/Pasol         | 31              | 1.83                      |
| Multiple handline          | Buldos, bundak        | 4               | 0.24                      |
| Bottom set longline        | Taan, palangre        | 21              | 1.24                      |
| Hand Instruments           | 1 0                   |                 |                           |
| Spear                      | Pana                  | 28              | 1.66                      |
| Harpoon                    | Sapang                | 1               | 0.06                      |
| Scoop net                  | Sarap                 | 3               | 0.18                      |
| Other Methods              | -                     |                 |                           |
| Compressor fishing         | Boso                  | 2               | 0.12                      |
| Electric fishing           | Kuryente              | 2               | 0.12                      |
| Total                      |                       | 1690            | 100.00                    |

Table 4. Estimated numbers of fishing gears used in Lake Mainit (2007-2008) based on ocular survey and interviews.

Mean catch rates of 10 major gears in Lake Mainit and Kalinawan River are shown in Figure 19. These values range from 8.3 kg/unit/day (*bungsod*) to as much as 70 kg/unit/day (*pukot palutaw*), and are relatively higher values than those landed in many coastal marine fisheries in Mindanao. Estimates of high catch rates for gears such as *pukot palutaw*, *skylab* and *sapang*, however, were based on single observations and, thus, are not representative of average catch levels for these gears. Although *baling* landed the second largest overall catch within the assessment period its average daily catch per gear unit was quite small at 4.72 kg/unit/day. Catch rates of different gear types have not taken into account the crew size or number of fishers per operation. A comparison of catch-per-unit- effort across the six sites (Table 5) shows that fishers from Santiago and Tubay obtain very low CPUE values, and *hence*, daily income from fishing possibly a result of using less efficient fishing gears and fishing in the less productive system of Kalinawan River than inside Lake Mainit.

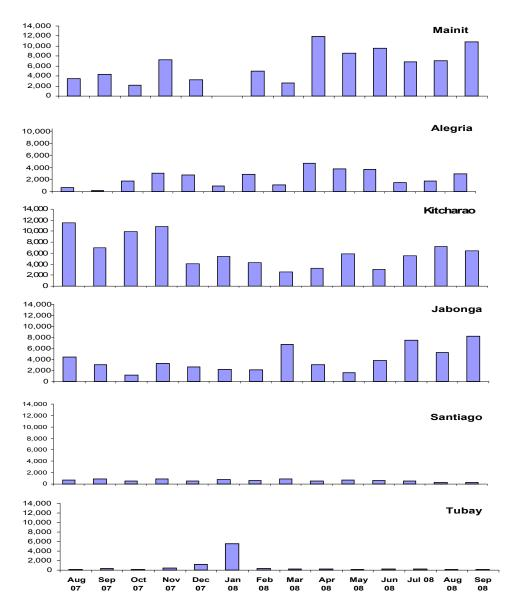
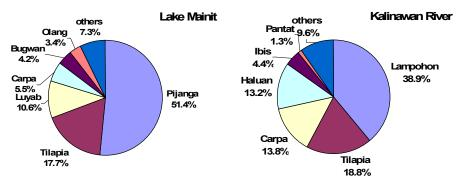


Figure 16. Monthly landed fish catch in six monitoring sites around Lake Mainit.



**Figure 17**. Relative abundance of the major finfish species in Lake Mainit and Kalinawan river from August 2007 to September 2008.

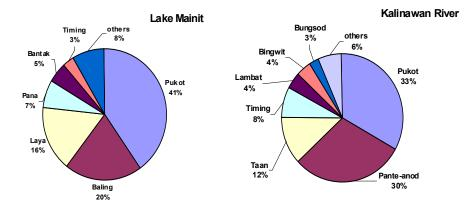
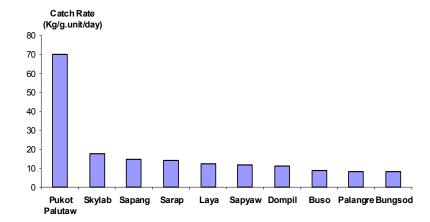
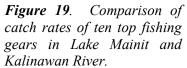


Figure 18. Relative contribution of major gear types in Lake Mainit and Kalinawan river fisheries.

|           | Mean Landed<br>Catch (kg) per<br>month | Mean No.<br>Fishers per<br>month | Mean No.<br>fishing days<br>monitored<br>per month | Mean No.<br>Fishers per<br>day | Mean Catch<br>per Fisher per<br>day (kg) |
|-----------|--|----------------------------------|--|--------------------------------|--|
| Mainit    | 6,334                                  | 909                              | 17   | 53                             | 6.97                                     |
| Alegria   | 2,235                                  | 535                              | 25   | 21                             | 4.18                                     |
| Kitcharao | 6,193                                  | 875                              | 23   | 38                             | 7.08                                     |
| Jabonga   | 3,958                                  | 382                              | 17   | 22                             | 10.37                                    |
| Santiago  | 607                                    | 199                              | 20   | 10                             | 3.05                                     |
| Tubay     | 383                                    | 333                              | 16   | 21                             | 1.16                                     |
| Total     | 19,711                                 | 3,232                            | 118  | 166                            |  |
| Average   | 3,285                                  | 539                              | 20   | 28                             | 5.47                                     |

Table 5. Summary profile on catch and fishing effort in Lake Mainit and Kalinawan river.





|    | Fishing Gear<br>or Method | Mainit | Alegria | Kitcharao | Jabonga | Santiago | Tubay | Mean<br>Catch<br>Rate<br>(kg/day) | Mean<br>Catch per<br>Hour<br>(kg/hr) |
|----|---------------------------|--------|---------|-----------|---------|----------|-------|-----------------------------------|--------------------------------------|
| 1  | Pukot Palutaw             |        |         |           | 35.00   |          |       | 35.00                             | 4.38                                 |
| 2  | Skylab                    | 18.00  |         |           |         |          |       | 18.00                             | 0.38                                 |
| 3  | Sapang                    |        |         | 14.68     |         |          |       | 14.68                             | 3.67                                 |
| 4  | Sarap                     | 8.99   |         | 18.66     |         |          |       | 13.83                             | 1.63                                 |
| 5  | Laya                      | 6.25   |         | 16.77     | 14.17   |          |       | 12.40                             | 1.55                                 |
| 6  | Sapyaw                    |        |         | 12.05     |         |          |       | 12.05                             | 3.44                                 |
| 7  | Dompil                    | 13.00  |         |           | 9.79    |          |       | 11.39                             | 1.42                                 |
| 8  | Buso                      |        |         | 9.29      |         |          |       | 9.29                              | 2.06                                 |
| 9  | Palangre                  | 14.67  |         |           | 6.30    |          | 4.30  | 8.42                              | 2.81                                 |
| 10 | Bungsod                   | 1.63   | 5.19    | 16.26     | 12.38   | 5.97     |       | 8.29                              | 0.12                                 |
| 11 | Buldos                    | 3.50   |         |           | 11.58   |          |       | 7.54                              | 1.57                                 |
| 12 | Timing/screen             | 12.54  |         |           | 7.33    | 1.85     |       | 7.24                              | 0.80                                 |
| 13 | Pukot palugdang           | 11.76  | 4.19    | 9.60      | 7.08    | 3.11     |       | 7.15                              | 0.89                                 |
| 14 | Timing                    | 7.86   | 5.48    | 4.24      |         |          |       | 5.86                              | 0.33                                 |
| 15 | Taan1                     | 9.53   | 3.00    | 3.25      | 8.85    | 3.49     | 2.05  | 5.03                              | 0.50                                 |
| 16 | Baling                    | 5.60   |         |           | 3.85    |          |       | 4.72                              | 1.18                                 |
| 17 | Bantak                    | 7.12   | 3.96    | 3.57      | 3.65    | 3.66     |       | 4.39                              | 0.20                                 |
| 18 | Lambat                    |        |         |           |         | 4.30     |       | 4.30                              | 1.07                                 |
| 19 | Begjo/Pana                |        |         |           | 4.12    |          |       | 4.12                              | 1.37                                 |
| 20 | Pana                      | 3.93   | 3.07    | 5.05      | 3.17    | 4.42     | 2.91  | 3.76                              | 0.94                                 |
| 21 | Palaksuhan                |        |         |           |         | 3.20     |       | 3.20                              | 0.40                                 |
| 22 | Taan2                     |        |         |           |         | 3.02     |       | 3.02                              | 0.30                                 |
| 23 | Kuryente                  | 3.00   |         |           |         |          |       | 3.00                              | 1.00                                 |
| 24 | Bingwit                   | 4.00   | 2.66    | 2.43      | 3.00    |          | 1.47  | 2.71                              | 0.42                                 |
| 25 | Sin-sin                   |        |         |           |         |          | 2.50  | 2.50                              | 1.25                                 |
| 26 | Darak                     |        |         |           | 2.00    |          |       | 2.00                              | 1.00                                 |
| 27 | Pontak                    |        |         | 2.00      |         |          |       | 2.00                              | 0.20                                 |
| 28 | Pasol                     |        |         |           |         |          | 1.46  | 1.46                              | 0.73                                 |
| 29 | Pante-taan                |        |         |           |         |          | 1.16  | 1.16                              | 0.33                                 |
| 30 | Mosket                    |        |         |           |         |          | 1.07  | 1.07                              | 0.27                                 |
| 31 | Pante-anod                |        |         |           |         |          | 1.06  | 1.06                              | 0.53                                 |
| 32 | Surit                     |        |         |           |         |          | 46.00 | 46.00                             | 30.67                                |
|    | Grand Total               | 131.37 | 27.56   | 117.85    | 132.28  | 33.02    | 63.99 | 266.64                            | 67.41                                |

Table 6. Mean catch rates or efficiency of various fishing gears and methods used in Lake Mainit fishery.

Another useful measure in comparing catching efficiency of fishing gears in Lake Mainit is to calculate the amount of catch per hour of fishing operation. The derived values in Table 6 indicate that some gears have large daily catches but longer duration of fishing results in lower catching efficiency on hourly basis. Values across gear types can help management decide on which gear would catch more fish with less effort and thus, reduce fishing costs.

#### **3.2 Population Biology and Stock Dynamics**

Detailed biological analysis was conducted on only two major fishes in Lake Mainit, namely, *pijanga* (*Glossogobius giuris*) and *bugwan* (*Hypseleotris agilis*), which were also studied in 1997-98 by Galicia and Lopez (2000). These two species of goby are the most popular and abundant native fishes in the lake and their catches support the local economy. Changes in the population dynamics of these important species are of interest to fisheries management, and detailed information in their biology is critical to development of measures to sustain their fisheries. Some biological characteristics are also provided on six other commercially important species of fish in Lake Mainit.

#### 3.2.1 Classification of Fishes of Lake Mainit

Lake Mainit has a very diverse fish community - classified into three different groups, namely, true freshwater fishes (lake and riverine), amphidromous fishes and catadromous fishes. The true freshwater fishes are confined either in the lake or river and include commercially important fishes such as catfish, mudfish, tilapia, common carp, endemic eleotrid and the white goby. Small lake fishes that are of low commercial importance include the climbing perch, spotted barb, priapium fish, freshwater halfbeak, and small freshwater cardinal fish known locally as "subok". Riverine fishes are those that inhabit any of the 28 tributary or watershed rivers, Kalinawan River, and the seasonal Pagusi Lake along the Kalinawan River.

The amphidromous fishes are euryhaline fishes (wide tolerance to salinity range) that migrate to Lake Mainit during periods of flooding and inundation (November to January) – a phenomenon of extreme water level rise that locals call *guob*. Amphidromous fishes include snappers, mullets, milkfish, scats, tarpons, ten pounders, and trevallies. These fishes are mostly caught by various kinds of traps along the Kalinawan River - a migration highway between Lake Mainit and the marine waters of Butuan Bay.

The catadromous fishes are represented by the giant mottled eel locally known as *kasili* and the tapiroid grunter locally known as *pigok*. These fishes grow in freshwater environments but migrate to marine waters during spawning. The giant mottled eel breeds in deep channels of the Indo-Pacific region particularly in southern Philippines, east of Indonesia, and west of New Guinea at depths reaching 400m (www.fishbase.org, version (04/2009). The tapiroid grunter breeds offshore near the mouth of Kalinawan River.

#### 3.2.2 Biological Characteristics of Major Fish Stocks

Length-frequency data on the two species of gobies are available from August 2007 to August 2008, covering more than 12 months of biological data which are viable for detailed analysis of growth, mortality, recruitment and other parameters needed to describe the population dynamics of these important fish species. Detailed analysis of length-frequency and biological data was made to obtain these parameter estimates using the computer software package FiSAT (ver. 1.2.0.2).

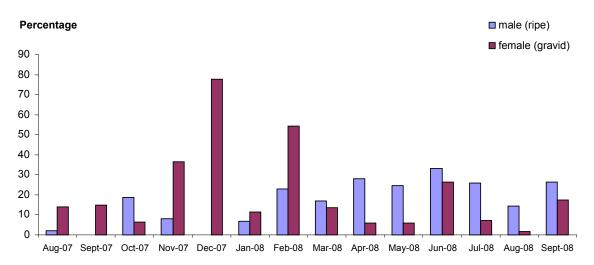
**The common goby** *Hypseleotris agilis* Herre. The common eleotrid locally known as *bugwan* (*Hypseleotris agilis* Herre) is a native fish species of Lake Mainit (see Fig. 6) that belongs to Family Gobiidae. It is an omnivorous fish that thrives in the littoral zone of the lake. Lake Mainit being the clearest lake in the Philippines has an extensive littoral zone due to its very high transparency of approximately 6.65m and corresponding 1% Photosynthetically Active Radiation (PAR) depth of 33.25m. This eleotrid can still be caught at these depths.

*H. agilis* exhibits secondary sexual dimorphism (male and female with different morphological attributes) and dichromatism (male and female with different color patterns). Dimorphic characters such as the genital papilla and coloration are distinct between the male and female *H. agilis*. The genital papilla in the male is narrow and tapered to the end while the female have broad, lunate and bilobed papilla (Escudero and Demoral, 1983). Coloration in *H. agilis* differs between the sexes; males appearing bright yellow in deep water and blue to dark blue in shallow water, while females have pale, dusky to light yellow body coloration.

*H. agilis* caught in Lake Mainit by beach seine (*baling*) and gillnet (*pukot*) ranged in size between 5.1 - 18.0cm although size ranges vary from month to month. The size range of *bugwan* observed in the present assessment is slightly smaller than the size range of 4.0-18.5cm studied by Galicia and Lopez (2000). Monthly length frequency distributions (see Appendix 4) show that May 2008 had the widest range and the months of September 2007, January and March 2008 had the narrowest size range. Monthly sex ratios of mature individuals of *H. agilis* generally show more female (M:F = 1:1.4) than male *bugwan*.

Gonadal maturity in *bugwan* exhibits monthly variations. Descriptions of the different stages of gonadal are provided in Appendix 5. Monthly gonadal stage frequency distributions for *bugwan* (Appendix 6) show the occurrence of gravid male and female fish in most months, indicating an ability to spawn continuously within an annual cycle. High percentages of gravid females were observed, however, between November to February 2008 (Fig. 20) with the peak occurring in December 2007. Data in January 2008 were too limited to exhibit agreement with this observed pattern. It is apparent in Fig. 21 that many immature individuals of *bugwan* are gathered throughout the year as expected when fishers continually use fine meshed nets such as beach seine (*baling*) and bottom-set gillnet (*pukot*) to catch goby and other demersal fish in the lake.

The length –weight relationship of *H. agilis* is presented in Table 7 as separated by sex and as overall values for the species. The derived value of regression slope (**b**) is 3.11 for combined sexes of *H. agilis*, indicating a positive allometric relationship, *i.e.* growth in weight tends to occur faster than growth in length. For an ideal fish which maintains dimensional equality, the isometric value of b would be 3, as occasionally observed in many species of fish (Allen 1938). The slope (**b**) value less than 3 indicates that a fish becomes more slender as it increases in length. Conversely, a slope value greater than 3 denotes stoutness or allometric growth (Pauly 1984). However, deviation from isometric growth is often observed, as most fish change their body shape as they grow. Estimates of length-weight parameters on a monthly basis are found in Appendix 7.



**Figure 20**. Monthly profile of spawning male and female *H. agilis* caught by beach seine and gillnet in Lake Mainit.

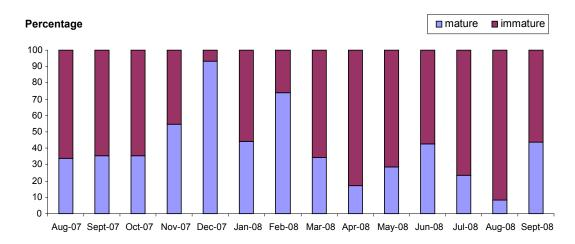


Figure 21. Proportion of mature to immature individuals of female *H. agilis* caught from Lake Mainit (August 2007-September 2008).

| Table 7. Length –weight relationships and rela | ated statistics for the two gobies collected in |
|--|---|
| Lake Mainit, Philippines.                      |   |

| Sex     | No.   | Lei  | ngth  | We   | ight   | Regres  | sion Para  | meters  |
|---------|---|--|---|--|--|---|--|---|
|         |   | min  | max   | min  | max  | a   | b  | R <sup>2</sup>  |
| Male    | 994   | 5.5  | 18  | 2  | 58   | 0.0102  | 3.1073   | 0.9439  |
| Female  | 1177  | 5.2  | 14.8  | 2  | 46   | 0.0096  | 3.1252   | 0.9511  |
| Overall | 2311  | 5.1  | 18  | 1  | 58   | 0.0099  | 3.1104   | 0.9517  |
| Male    | 2278  | 5.9  | 22  | 2  | 100  | 0.0088  | 3.0348   | 0.9296  |
| Female  | 2845  | 5.7  | 24.1  | 2  | 128  | 0.0079  | 3.0792   | 0.9273  |
| Overall | 5629  | 5  | 24.1  | 1  | 128  | 0.0051  | 3.2457   | 0.9414  |
|         | Male<br>Female<br>Overall<br>Male<br>Female | Male994Female1177Overall2311Male2278Female2845 | min   Male 994 5.5   Female 1177 5.2   Overall 2311 5.1   Male 2278 5.9   Female 2845 5.7 | min max   Male 994 5.5 18   Female 1177 5.2 14.8   Overall 2311 5.1 18   Male 2278 5.9 22   Female 2845 5.7 24.1 | min max min   Male 994 5.5 18 2   Female 1177 5.2 14.8 2   Overall 2311 5.1 18 1   Male 2278 5.9 22 2   Female 2845 5.7 24.1 2 | min max min max   Male 994 5.5 18 2 58   Female 1177 5.2 14.8 2 46   Overall 2311 5.1 18 1 58   Male 2278 5.9 22 2 100   Female 2845 5.7 24.1 2 128 | min max min max a   Male 994 5.5 18 2 58 0.0102   Female 1177 5.2 14.8 2 46 0.0096   Overall 2311 5.1 18 1 58 0.0099   Male 2278 5.9 22 2 100 0.0088   Female 2845 5.7 24.1 2 128 0.0079 | min max min max a b   Male 994 5.5 18 2 58 0.0102 3.1073   Female 1177 5.2 14.8 2 46 0.0096 3.1252   Overall 2311 5.1 18 1 58 0.0099 3.1104   Male 2278 5.9 22 2 100 0.0088 3.0348   Female 2845 5.7 24.1 2 128 0.0079 3.0792 |

Results of length-frequency analysis using FiSAT are presented in Table 8. Growth parameters of *H. agilis* show an asymptotic length,  $L_{\infty}$ , of 19.16 cm and a relatively slow growth rate of 0.27 per year (Fig. 22). Total mortality was estimated at 1.55 year<sup>-1</sup>, natural mortality at 0.87 year<sup>-1</sup>, and fishing mortality at 0.66 year<sup>-1</sup>. The ratio of fishing to total mortality represents an estimate of exploitation rate E at 0.43, suggesting optimum exploitation as commonly observed among small, fast-growing fishes in tropical countries (Silvestre, et al. 1991). Recruitment of *H. agilis* shows a bimodal pattern with slightly unequal pulses (Fig. 23). Most tropical fishes have polymodal recruitment patterns indicating multiple spawnings within a year. Monthly gonadal maturity profile of *H. agilis* (see Fig. 20) indicates a tendency toward continuous spawning, and thus, recruitment, albeit at different intensities throughout the year. Fecundity of female *Bugwan* is variable across individuals, ranging between 64,097 – 117,416 eggs/gonad, thus a large capacity for producing abundant young in the lake.

| Parameter                     | Hypseleotris agilis     | Glossogobius giuris     |
|-------------------------------|-------------------------|-------------------------|
| Total Number (N)              | 2,826                   | 6,262                   |
| $L\infty$ (cm)                | 19.16                   | 25.73                   |
| K (per year)                  | 0.27                    | 0.27                    |
| Total Mortality (Z)           | 1.55                    | 1.62                    |
| Natural Mortality (Pauly's M) | 0.87                    | 0.82                    |
| Fishing Mortality (F)         | 0.66                    | 0.80                    |
| Exploitation Rate (E)         | 0.43                    | 0.50                    |
| Recruitment Pattern (Annual)  | Bimodal; Unequal pulses | Bimodal; Unequal pulses |
| Fecundity (no. eggs/gonad)    | 64,097 - 117,416        | 52,618 - 248,023        |

Table 8. Parameter estimates of population dynamics of the two common gobies of Lake Mainit.

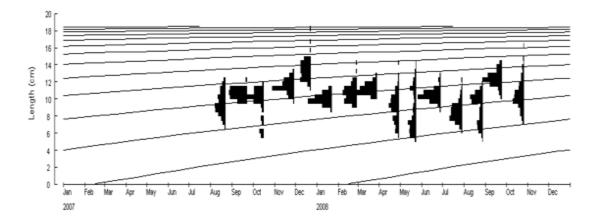
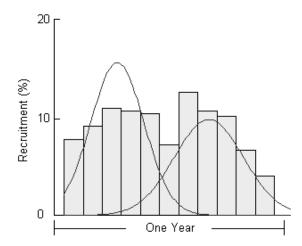


Figure 22. Growth curve of *Hypseleotris agilis* generated by FiSAT ( $L\infty = 19.16$ cm; K = 0.27 year<sup>-1</sup>).

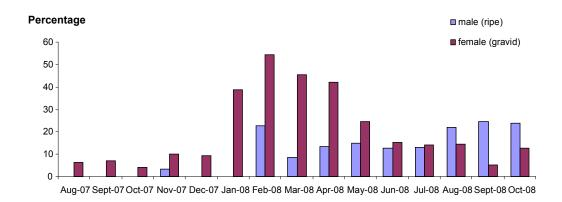


*Figure 23.* Bimodal pattern of annual recruitment of H. agilis in Lake Mainit.

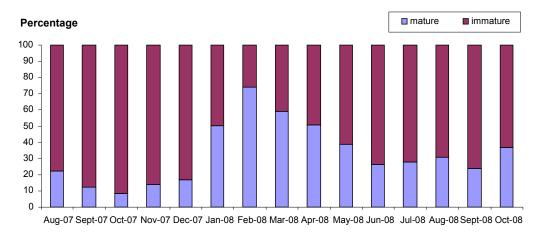
**The White Goby** (*Glossogobius giuris*) Herre. The white goby (*Glossogobius giuris*) locally known as *pijanga* (Fig. 4) is characterized by having fused ventral fins which are used functionally to anchor on substrates. The *pijanga* from Lake Mainit are found in littoral and limnetic zones and support a major fishery in the lake ecosystem.

The *G. giuris* catches from Lake Mainit during August 2007 to September 2008 range in size from 50 - 241 mm, which are smaller than the size range of 25 to 305 mm reported by Galicia and Lopez (2000) (Appendix 8). Monthly gonadal stage frequency distributions show variation of peaks from month to month (Fig. 24; Appendix 9). Monthly sex ratios are variable, with the tendency toward more female than male (M:F = 1:1.46) individuals.

A description of gonadal maturity stages of pijanga is presented in Appendix 5. The occurrence of ripe male and gravid female fish in all months suggests the ability of *pijanga* to spawn throughout the year. The present results suggests a single spawning peak as indicated by high frequencies of gravid female *G. giuris* between January to April 2008 that peaks around February (Fig. 25). Galicia and Lopez (2000) reported that spawning in both species of goby in Lake Mainit occurred twice a year (i.e., bimodal pattern). The earlier study observed that spawning in *pijanga* peaked on August to September then on December to January. Spawning in *bugwan* took place in July to August, then September to October. On the other hand, the monthly profile on gonadal maturity presented by Galicia and Lopez (2000) did not show a distinct bimodal seasonality. Moreover, the interval between the two spawning peaks that Galicia and Lopez (2000) reported was too close (by 1-2 months) that it can be assumed that the two peaks were just one. The periods corresponding to the peaks show overlaps with the observations of the present study (January to April in *pijanga;* November to February in *bugwan*).



**Figure 24**. Monthly profile of spawning male and female *G. giuris* caught by beach seine and gillnet from Lake Mainit for the period August 2007-October 2008.



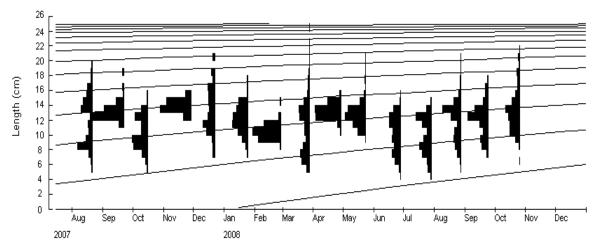
**Figure 25**. Proportion of mature to immature individuals of female *G. giuris* caught from Lake Mainit (August 2007-October 2008).

At least both studies on the biology of gobies in Lake Mainit agree that spawning in *pijanga* and *bugwan* may occur throughout the year. It is interesting to note that the high frequency of gravid stage in *pijanga* coincided with the onset of seasonal *guob* (November – February). This result becomes useful in planning conservation measures to protect the fish during its critical spawning period that may coincide with environmental phenomena and human-associated impacts.

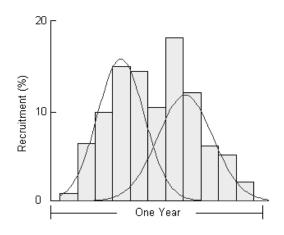
Just like *H. agilis* the length–weight relationship in *G. giuris* (Table 7) also shows a positive allometric pattern (weight increases faster than length) with a derived value of the regression slope (b) of 3.25 for combined sexes of *pijanga*. As the two gobies are close relatives that share a common habitat it is not surprising that they exhibit similar morphological and growth characteristics.

Growth parameters of *G. giuris* show an asymptotic length,  $L_{\infty}$  of 25.73 cm and a growth rate, K, of 0.27 per year (Table 8; Fig. 26). The slow growth rate (small K value) is

unexpected as gobies are fast growing fish. Galicia and Lopex (2000) obtained very high K values for *G. giuris* (K=1.752 year<sup>-1</sup>) and *H. agilis* (K=1.158 year<sup>-1</sup>) indicating fast growth in these gobies. Other studies estimated a range of K (0.70-0.99 year<sup>-1</sup>) values on *G. giuris* from other places in the Philippines. The estimated total mortality of 1.62 year<sup>-1</sup> is higher than that obtained in *H. agilis*, while natural mortality is slightly lower at 0.82 year<sup>-1</sup>. A higher fishing mortality at 0.80 year<sup>-1</sup> results in a higher exploitation rate E of 0.50, suggesting optimum exploitation. Silvestre et al. (1991), on the other hand, maintains that small, fast-growing fishes in tropical countries tend to be overexploited easily, with optimum E within the range of 0.2-0.5.



**Figure 26**. Growth curve of *G. giuris* generated by FiSAT using monthly length-frequency data  $((L\infty = 25.73 \text{ cm}; \text{K} = 0.27 \text{ year}^{-1}).$ 



*Figure 27. Bimodal pattern of annual recruitment of G. giuris in Lake Mainit indicating unequal spawning pulses.* 

Recruitment of *G. giuris* also shows a bimodal pattern with unequal pulses (Fig. 27). Monthly gonadal maturity profile of *G. giuris* (Fig. 23) indicates a tendency towards continuous spawning throughout the year. Fecundity of female *pijanga* is widely variable, ranging between 52,618 - 248,023 eggs/gonad but on the average is higher than that of *Bugwan*. This result indicates *Pijanga* has a large capacity for higher recruitment, producing abundant young to replenish stocks in Lake Mainit.

**Other commercially important fishes.** Some biological data were obtained on six commercially important fishes, including three (3) top (or apex) predators and three exotic or introduced fishes. The apex predators occupy three different habitats around the lake: the giant mottled eel *A. marmorata* is mostly caught in rivers, *C. striata* inhabits the littoral zone and floodplain, and *G. celebius* occupies the benthic and rocky zones. During its juvenile stage *G. celebius* coexists with *G. giuris* in sympatric association but in the adult stage it becomes solitary, becoming yellowish in color and growing relatively larger than the white goby. The three exotic species: *O. niloticus, O. mossambicus, and C. carpio,* inhabit the littoral and benthic zones and are largely caught in Kitcharao, Jabonga, and along the stretch of the Kalinawan River. The common tilapia (*O. mossambicus*) is known to grow slower than *O. niloticus* in Lake Mainit.

Estimates of length-weight parameters, size ranges, and other related statistics are presented in Table 9 for six commercially important species. Eels and carps can grow to very large sizes and biomass, Sex ratios among other commercially important fishes tend toward more female than male individuals, although it is also surprising that the 61 specimens of *A. marmorata* examined were all female. Scientific literature worldwide report that male eels are often found only in estuaries and mouth of rivers, thus, explaining the unintended bias of female eels in the samples. The apex predators have positive allometric growth.

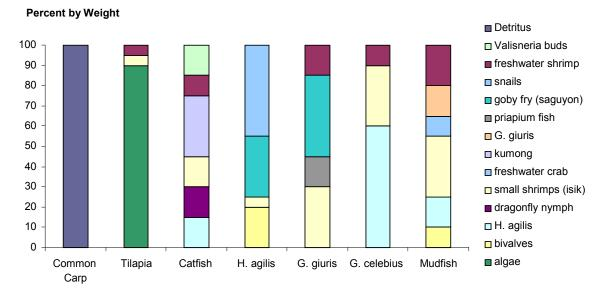
| Species                           | Local<br>Name | N   | а     | b    |      | Range<br>m) | Wei  | ght (g) | Sex Ratio  |
|-----------------------------------|---------------|-----|-------|------|------|-------------|------|---------|------------|
| -                                 | Name          |     |       |      | Min  | Max         | Min  | Max     | M:F        |
| Anguilla<br>marmorata             | Kasili        | 61  | 0.003 | 3.02 | 44   | 112         | 185  | 4,800   | All female |
| Channa striata<br>Cyprinus carpio | Hayuan        | 443 | 0.006 | 3.12 | 23.5 | 51          | 95   | 1,250   | 1:4.76     |
| carpio<br>Glossogobius            | Karpa         | 78  | 0.026 | 2.91 | 24.5 | 87          | 248  | 11,100  | 1:1.58     |
| celebius<br>Oreochromis           | Pijanga       | 172 | 0.008 | 3.08 | 14   | 33.5        | 23.6 | 374     | 1:1.37     |
| mossambicus<br>Oreochromis        | Lipunan       | 47  | 0.030 | 2.85 | 10.1 | 18.2        | 21   | 115     | 1:1.76     |
| niloticus                         | Tilapia       | 909 | 0.026 | 2.91 | 7.1  | 37          | 8    | 920     | 1:1.39     |

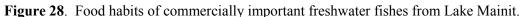
Table 9. Length – weight relationship and other statistics for six other commercially important species from Lake Mainit.

### Food and Feeding Habits

The food habits of seven commercially important freshwater fishes from Lake Mainit were determined based on their stomach contents (Fig. 28). Major commercial fishes from Lake Mainit can be classified as carnivores, omnivores, and detritivores. Carnivorous fishes from Lake Mainit include the mudfish (*C. striata*), the golden tank goby (*G. celebius*), the white goby (*G. giuris*), and the Mainit eleotrid (*H. agilis*). Omnivorous fishes include the walking catfish (*Clarias batrachus*) and the Nile tilapia (*O. niloticus*), while detritivorous fishes are represented by the common carp (*C. carpio*).

Cluster analysis based on similarity of stomach contents are presented in Fig. 29. It is noted that the diets of *G. celebius* and *C. striata* are most similar than that of other fishes. Being the only detritivore in the group of fish from Lake Mainit subjected to food type analysis, the common carp is found in the outermost food habit cluster. The mudfish *C. striata* is an apex predator in Lake Mainit, preying on small shrimps and fish. The two most common prey items in Lake Mainit are the small schooling freshwater shrimp (*Isik*) and the shrimp commonly called *ulang* (*Macrobrachium lanciefrons*) which are found abundant along the littoral zone. The abundant *H. agilis* is possibly the most preyed upon fish by other piscivore fishes such as mudfish and the golden tank goby. The eleotrid goby *H. agilis* and white goby *G. giuris* show cannibalistic behavior as they feed upon the *saguyon* which are found abundant near the edge of the littoral zone. *Saguyon* is a collective term referring to mixed fry of *H. agilis* and *G. giuris* which becomes a main source of food for other fishes in the lake following the spawning season of the two gobies.





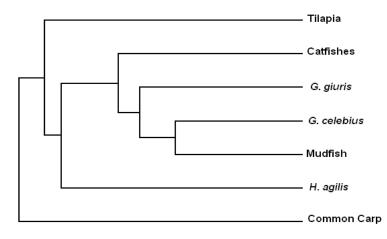


Figure 29. Dendrogram showing similarity in food habits of fishes from Lake Mainit. The dendrogram is an output of cluster analysis based on paired group algorithm using Bray-Curtis similarity index.

The golden tank goby and the mudfish are lie-in-wait predators that rely on ambush of prey items. The mudfish are usually found in the littoral areas (i.e. benthopelagic) with algae and marsh grasses. The golden tank

goby frequents areas with rocks and sometimes remain solitary on the bottom. The white goby in Lake Mainit is a rover predator that frequent the littoral and the limnetic zone of the lake.

### 3.3 Socio-Economics, Institutional Arrangements, and Intervention Programs

#### 3.3.1 Political jurisdiction and economy

Lake Mainit belongs to two provincial jurisdictions in Caraga Region: Agusan del Norte and Surigao del Norte. The municipalities along Lake Mainit and Kalinawan River are classified as fourth (Mainit, Jabonga, and Santiago) to fifth class (Alegria, Kitcharao, and Tubay) economies based on the LGU's average annual income in the last three calendar years. Fourth class municipalities must generate an annual income from Php20-30 million while fifth class municipalities should earn from Php10-20 million. The level of municipal classification of Lake Mainit LGUs (Table 10) had not changed since 2000, indicating that municipal revenues have not improved in the last seven years.

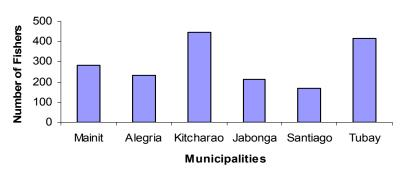
Table 10. Income classification and population of the six municipalities around Lake Mainit and Kalinawan River as of 2000.

| Province          | Surigao  | del Norte |           | Agusan d | el Norte |          |
|-------------------|----------|-----------|-----------|----------|----------|----------|
| Municipality      | Mainit   | Alegria   | Kitcharao | Jabonga  | Santiago | Tubay    |
| Class             | $4^{th}$ | $5^{th}$  | $5^{th}$  | $4^{th}$ | $4^{th}$ | $5^{th}$ |
| Population        | 23,417   | 12,923    | 14,604    | 20,501   | 17,925   | 17,668   |
| No. of Households | 4,621    | 2,350     | 2,623     | 3,742    | 2,651    | 3,336    |

Source: Provincial Profiles

#### 3.3.2 Relevant Demographics & Economic Activities

Estimates of fishing population in coastal barangays surrounding Lake Mainit (Fig. 30) obtained from three sources, namely, Focus Group Discussion in 46 barangays (Fig. 31) around the lake and river, municipal profiles, and inventory by the local research partners (LRPs) show wide variations (Table 11). Estimates of fisher population by FGD participants were much higher than the number validated by the LRPs from each municipality, with the exception of Alegria where the FGD estimate is much too low. Based on data provided to the



LRPs by barangay officials, BFARMCs and fisherfolk associations, a total of 1,754 fishers depend on the fisheries resources of Lake Mainit and Kalinawan River. Data on full-time and part-time fishers are, however, incomplete as fisher registration was not religiously made each year.

*Figure 30*. *Profile of fisher population around Lake Mainit.* 



San Pedro, Alegria, SDN

Quezon, Mainit, SDN San Pedro,



Bangayan, Kitcharao, ADN

Bunga, Jabonga, ADN



Lapaz, Santiago, ADN

Poblacion, Tubay, ADN

**Figure 31.** A series of focus group discussions was conducted in the six municipalities around Lake Mainit and Kalinawan River to obtain relevant data on fishing effort and socio-economics of fishing households.

| Province                                  | Surigao | del Norte |           | Agusan  | del Norte |       | Total |
|---|---------|-----------|-----------|---------|-----------|-------|-------|
| Municipality                              | Mainit  | Alegria   | Kitcharao | Jabonga | Santiago  | Tubay |       |
| Shore population*                         | 2007    | 2005      | 2004      | 2004    | 2006      | 2004  |       |
|   | 18,817  | No data   | 10,056    | 4,582   | 211       | 8,778 |       |
| No. of Fishers:<br>(Based on LRP* survey) | 280     | 233       | 444       | 212     | 170       | 415   | 1,754 |
| Full time                                 | 99      | No data   | 54        | No data | 45        | 290   | -     |
| Part time                                 | 170     | No data   | 390       | No data | 125       | 125   | -     |

Table 11. Lakeshore and fishing populations in Lake Mainit municipalities.

\*Data from Local Research Partners (Municipal Agriculture Offices), 2008

On the average, about 27.8% of these fishers are full-time while the rest only fish on a part-time capacity, presumably because they have other livelihood opportunities. More fishers (69.9%) are engaged full time in fishing in Tubay than in Mainit (35.4%), Santiago (26.5%), and in Kitcharao (12.2%). In many municipalities around Lake Mainit fishing comes secondary, as the wide agricultural land attract lakeshore residents to go on farming.

Fisherfolk communities around Lake Mainit and environs have diversified livelihoods, clearly a response to depleted incomes from fishing. For full time fishers, fishing in Lake Mainit and Kalinawan River is the main source of income (85%), followed by farming (12%). Other minor income-generating activities are operating a sari-sari store, engaging in small-scale mining and many others (Fig 32). For part time fishers, farming is the main source of income supplemented by fishing and other livelihood options (Fig. 33) especially in Jabonga and Santiago.

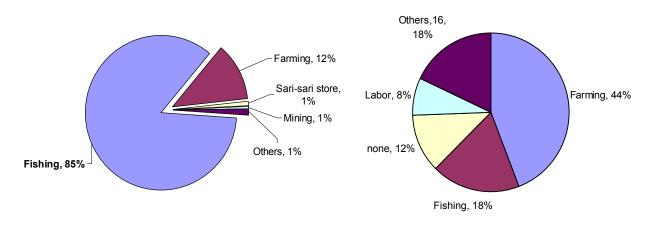


Figure 32. Primary and secondary sources of income of full time fishers.

**Figure 33**. Primary and secondary sources of income of part-time fishers.

An estimated 1,546 fishing boats are owned by fishers in the six municipalities, 53% of these are motorized (owned mostly by Tubay fishers) and 47% are non-motorized bancas of dugout canoes with or without outriggers (Fig. 34). It should be noted that most of the 462 boats in Tubay are engaged in marine fishing rather than in Kalinawan River. Majority of the fishing boats in the five municipalities are non-motorized indicating the municipal or artisanal nature of their fishing activities.

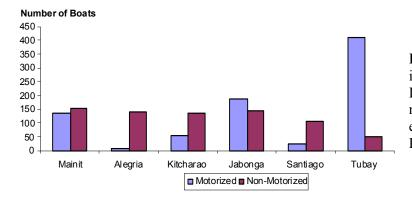


Figure 34. Profile of fishing boats in the six municipalities around Lake Mainit. Most of the motorized boats in Tubay are engaged in marine fishing in Butuan Bay.

#### 3.3.3 Economics of Lake Mainit Fisheries

Municipal or small-scale fishermen in the Philippines are considered among the poorest sectors of society. The fishers living off the fisheries resources of Lake Mainit are no exception, earning marginal incomes from using a highly diverse gear technology. The lake is state-owned but the agricultural lands and the ricefields bordering the lake and Kalinawan River are privately owned. Much of the land is claimed as ancestral domain of the native Mamanwa tribe and their descendants are still visible in the lowlands, although most of them had moved to the uplands. A number of fishers have been identified as belonging to this tribe. About only 34% of the fisherfolk have permanent tenure, owning a lot and house either through inheritance or purchase; the rest either rent or squat in privately owned land.

#### **Income from fishing**

Output from focus group discussions showed that incomes derived from fishing varied among fishers in Lake Mainit and Kalinawan River depending on the type and number of gears they operate and on the fishing season (Table 12). On the average, daily income per fisher ranges from P223 during the lean months to as much as P1,537 during peak season. Certain gears have meager incomes during the lean fishing season, such as *bingwit, taan,* and *pukot*. Gears such as *baling, pana, laya, bungsod,* and *timing* seem to be quite profitable, earning moderate daily incomes even during lean months, and potentially large incomes during peak seasons when they experience "jackpot" catches. Some fishers using *bantak* experience widely variable income, from negative to as high as Php2,625 in a day's fishing.

Table 12. Derived estimates of gross sales and net income of fishers using different fishing gears during lean and peak fishing seasons.

| Gear Type | Crew<br>Size |      | Catch<br>trip) | Mean<br>Price<br>(P/kg) |       | ss Sales<br>(P) | Cost per<br>Trip (P) | per I | y Income<br>Fisher<br>P) |
|-----------|--------------|------|----------------|-------------------------|-------|-----------------|----------------------|-------|--------------------------|
|           |              | Peak | Lean           |                         | Peak  | Lean            |                      | Peak  | Lean                     |
| Baling    | 7            | 125  | 18             | 70                      | 8,750 | 1,260           | 150                  | 1,229 | 159                      |
| Bantak    | 1-2          | 90   | 2              | 60                      | 5,400 | 120             | 150                  | 2,625 | -30                      |
| Bingwit   | 2            | 20   | 4              | 60                      | 1,200 | 240             | 75                   | 563   | 83                       |
| Taan      | 1-2          | 12   | 3              | 60                      | 720   | 180             | 100                  | 310   | 40                       |
| Bungsod   | 2            | 50   | 15             | 70                      | 3,500 | 1,050           | 100                  | 1,700 | 475                      |
| Laya      | 2            | 90   | 7              | 70                      | 6,300 | 490             | 150                  | 3,075 | 170                      |
| Pana      | 1            | 20   | 5              | 70                      | 1,400 | 350             | 75                   | 1,325 | 275                      |
| Pukot     | 1-2          | 3    | 2              | 70                      | 210   | 140             | 100                  | 55    | 40                       |
| Timing    | 1-2          | 100  | 15             | 60                      | 6,000 | 900             | 100                  | 2,950 | 800                      |
| Mean      |              | 57   | 8              |                         |       |                 | 111                  | 1,537 | 223                      |

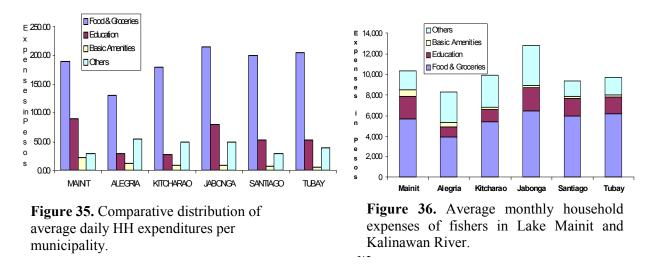
Traps such as *timing* and *bantak* are popularly used by the most number of fishers in Lake Mainit and Kalinawan River because of lower fishing costs while obtaining large gross sales, resulting in larger net incomes between Php2,700-3,000. The modified cast net (*laya* with light), fish corral (bungsod), and seine (baling) command good daily income per fisher at P1,300-3,000. Wide variations in fisher income between seasons is influenced by changing market prices of fish. Off-vessel prices range widely based on quality and size of fish and quantity of catch. The FGD participants declared that all gears are operated daily for the whole year except during typhoons characterized by rough and turbid waters.

Monitoring of landed catch from six municipalities around the lake and river from August 2007 to September 2008 showed that, all gear types considered, Lake Mainit fishers obtained a mean CPUE value of 5.47 kg/fisher/day. At the prevailing average price of fish at Php60/kg, this value translates to a gross daily income of Php328, or a net daily income of Php217 after deducting the average cost of fishing operation (Php111/day). An estimated monthly income of Php4,340 from fishing in Lake Mainit on an average of 20 days a month falls below the poverty threshold for an average family in rural Philippines.

### **Household Expenditures**

The pattern of expenditures of a fishing household around Lake Mainit comprise of four basic components, namely: food (rice, viand and groceries), educational expenses (fare, allowance, and tuition), payment for basic amenities (medicine, water and light/electricity) and other miscellaneous expenses. The biggest chunk goes to food, comprising 57-69% of the daily budget of a family (Fig. 35 & 36).

The average household around Lake Mainit needs Php228-353 to cover their basic daily requirements. Overall, lakeshore residents of Mainit, Jabonga, and Tubay have the largest daily expenditures. Although fish and other aquatic products are often available for the fishers' family, sometimes they have to buy other viand for variety. These expenses are relative to family size that ranges from 4-10 members per household with an average of seven. These estimates indicate that the daily income of fishers (mean of Php223) from fishing can barely support the essential needs of an average-sized family around the lake.



### М

Monthly household expenses range from Php8,2700 (Alegria) to about Php12,829 (Jabonga). Education is regarded as important expense item by most fisherfolk, spending from Php990 to Php2,230 on tuition, daily fare and allowance. Expenses for basic amenities such as potable water and electricity is oftentimes within the minimum. Other families, however, can afford to have refrigerators and cassette players, and thus, incur higher electricity costs. Budgetary costs for health and medicines are rather high in some families with maintenance pills, but oftentimes the family resort to herbs and other health remedies known in the area.

Monthly income of the average fisher is surely not enough to meet monthly expenses. On the other hand, most fishers spend a substantial sum on miscellaneous expenses such as cigarettes, cellphone load, gambling bets for card and number games, and 'snacks' that include alcoholic drink such as *tuba* and *kulafu*. On top of meager incomes from fishing, loose spending patterns and no prioritization of expenditures may have caused the destitute situation in most fishing villages. Fishers around Lake Mainit need to do either of two things in order to make both ends meet: earn more income from fishing and other sources, or manage their daily budgets by inhibiting from needless expenditures. Many families in Santiago engage in small-scale mining along the Kalinawan River (Fig. 37), scouring the lakeshore sediments for precious gold and other metals.



**Figure 37**. Family-based (left) and mechanized (right) gold panning operations along Kalinawan River.

### 3.3.4 Fisheries-Related Issues and Concerns

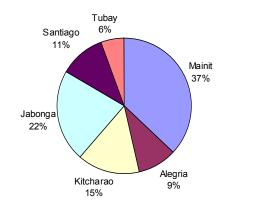
The residents of lakeshore communities around Lake Mainit identified several issues and concerns in connection with fisheries-based livelihood, living conditions and sociopolitical situation around the lake. A compilation of these issues is presented in Table 13, classified arbitrarily based on the following categories: management/governance issues, lack of funds for programs, use of destructive fishing gear, declining fish stock, and habitat or environmental concerns. Problems related to fisheries management and environmental governance top the list (46%), followed by habitat/environmental degradation (21%), while issues related to continued use of destructive/illegal fishing gears, decreasing fish catch and inadequate funds for management comprise the remaining 33% of issues perceived by fisherfolk and other FGD participants.

| Municipality | Poor       | Inadequate | Destructive | Declining | Habitat/    | Total |
|--------------|------------|------------|-------------|-----------|-------------|-------|
|              | Management | Funds      | Gear Use    | Stock     | Environment |       |
| Mainit       | 11         | 3          | 3           | 1         | 4           | 22    |
| Alegria      | 14         | 5          | 4           | 0         | 4           | 27    |
| Kitcharao    | 8          | 1          | 2           | 4         | 5           | 20    |
| Jabonga      | 8          | 1          | 2           | 4         | 5           | 20    |
| Santiago     | 20         | 5          | 5           | 7         | 9           | 46    |
| Tubay        | 16         | 4          | 2           | 2         | 8           | 32    |
| Total        | 77         | 19         | 18          | 18        | 35          | 167   |

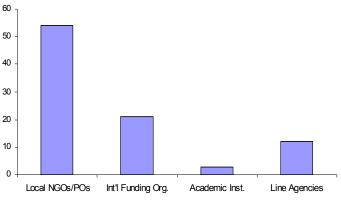
Table 13. Summary of fisheries-related issues and other problems and concerns in the municipalities around Lake Mainit.

#### 3.3.5 Intervention Programs

Lake Mainit is a highly productive wetland ecosystem which has, naturally, attracted the attention of many government agencies and non-government organizations (NGOs) alike. Local communities around the Lake are also politically active, with more than 50 people's organizations (PO's) and local organizations involved in various livelihood and resource management initiatives (Fig. 38). At least 21 international organizations, 12 national line agencies and 3 academic institutions have come to Lake Mainit for a variety of social, economic and research interventions (Fig. 39). The intervention programs are categorized arbitrarily into the following: livelihood options, credit facilities for financial assistance, health care, infrastructure, and environmental programs, based on accounts of FGD participants, barangay/organization's officials, and household respondents. Most of the livelihood projects are on livestock dispersal (introduced since 1980s), farming, provision of farming implements, and fish culture. Financial assistance is largely on small-scale lending to POs and organization members, but several programs have supported infrastructure and health facilities (Table 14). Several national and foreign funding agencies have supported these various programs.



**Figure 38**. Profile of local NGOs and POs in the six municipalities around Lake Mainit.



**Figure 39**. Profile of institutions that have introduced intervention programs around Lake Mainit.

Environmental rehabilitation projects are quite limited, with a focus on tree planting and establishment of fish sanctuaries in Lake Mainit at Alegria and Kitcharao. Among the six municipalities around Lake Mainit covered by the present project, Alegria, Jabonga and Santiago appear to be the most benefited by these intervention programs (Fig. 40), while Tubay has the least number of support programs.

Several development programs were introduced in Lake Mainit and its surrounding municipalities. These programs are categorized arbitrarily into the following: livelihood assistance, credit/financial assistance, health care and sanitation services, infrastructure, and environmental programs. These are based on the accounts of FGD participants, barangay/organization's officials, and household respondents. Most of the livelihood projects

are on livestock dispersal (introduced since 1980s), farming, provision of farming implements, and fish culture (Table 14). Financial assistance is largely on small-scale lending to POs for micro-enterprise development to encourage entrepreneurship. Infrastructure projects are more on buildings in support to social services and health facilities, support to livelihood enterprises and physical development of the municipality. Environmental rehabilitation projects are quite limited in the upland and lake ecosystems. In the upland are micro-enterprise developments under the CBFM program while lakeshore interventions are activated by the CBRM program. In the lake, establishment of fish sanctuaries and lake grass protected areas were done under the program. Parallel to conservation are enhancement of fish stock through dispersal of tilapia and carp fingerlings, and improving fish catch by distribution of gill nets to the POs and introduction of fish cage culture. Tree planting was also initiated by some POs.

| Programs/Projects               | Mainit | Alegria | Kitcharao | Jabonga | Santiago | Tubay |
|---------------------------------|--------|---------|-----------|---------|----------|-------|
| . Livelihood:                   |        |         |           |         |          |       |
| Hog dispersal                   | Х      | Х       | Х         | х       | х        | Х     |
| Goat dispersal                  | Х      | Х       |           | х       | х        |       |
| Carabao dispersal               |        | Х       | Х         | х       | х        |       |
| Chicken dispersal               | Х      | Х       |           | х       | х        |       |
| Cow/cattle dispersal            |        | Х       | Х         |         | х        |       |
| Turtle farm machine             |        |         |           |         | х        |       |
| Hunger MitigationProgram        | Х      | Х       | Х         |         |          |       |
| Upland-Lowland farming          |        |         |           | х       | х        |       |
| Fish Cage culture               | х      | Х       | Х         | Х       | Х        |       |
| 2. Financial assistance:        |        |         |           |         |          |       |
| Lending                         | Х      | Х       | Х         | х       | Х        | Х     |
| Vending: meat, food             |        |         |           | х       |          | Х     |
| Sari-sari Store                 | Х      | Х       | х         | Х       | х        | х     |
| 3. Health Care:                 |        |         |           |         |          |       |
| Health Center                   | Х      | Х       | Х         | х       | х        |       |
| Botica sa Barangay              |        | х       |           |         |          |       |
| Birthing Clinic                 |        | х       |           | х       |          |       |
| Disease Control/Treatment       |        | Х       |           | х       |          |       |
| Daycare Center                  | х      | Х       | Х         | х       | х        |       |
| Senior Citizen Center           |        |         |           | Х       | х        |       |
| 4. Infrastructure:              |        |         |           |         |          |       |
| School Building                 | Х      |         |           |         |          |       |
| Water System                    | Х      | х       | х         | х       | х        |       |
| Solar Power                     |        |         |           | х       | х        |       |
| River spillway                  |        |         |           | х       |          |       |
| Farm to market road             | Х      | х       | Х         | Х       | х        |       |
| 5. Environmental rehabilitation |        |         |           |         |          |       |
| Fish Sanctuary                  | х      | х       | х         | х       | х        |       |
| Tree Planting                   | X      |         | X         |         |          |       |
| Fish dispersal                  | Х      | х       | Х         | х       | х        |       |
| Lakegrass Protected Zone        |        |         | х         |         |          |       |

Table 14. Intervention programs and projects introduced in Lake Mainit communities.

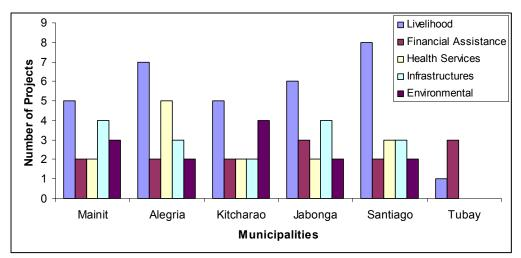


Figure 40. Number of intervention activities per municipality.

### 4. MANAGEMENT IMPLICATIONS AND RECOMMENDATIONS

Results of the fisheries resource assessment project have indicated that fish production from the lake has been rapidly declining over the last two decades, and that most fishers are earning marginal incomes barely enough to meet basic daily needs such as food, education of children, and health. Lake Mainit experiences the typical syndrome of a threatened fisheries: biodiversity loss, high fishing pressure, use of unsustainable fishing gears and methods, declining fish catch and catch-per-unit-effort, decreasing size of fish caught, and marginal or meager fisher incomes.

### 4.1 Threatened Fisheries and Biodiversity

The latest inventory of finfish resources in the lake and Kalinawan river suggests that majority of the finfish species (>65%) in the lake and river are migratory (catadromous and anadromous), using the Kalinawan River as their only route to move between the lake and Butuan bay waters. At least 13 species (35%) listed in Pauly et al's (1990) report were not observed in the present study. Conversely, some 17 species reported in this study were not listed in the earlier report. The difference in species composition of the lake fish resources through time may be due to several reasons. Some species may have become locally extinct due to overfishing, the increased prominence of introduced or exotic species (such as tilapia, carp, and catfish), or degrading water quality because of increasing mining activities. Introduction of exotic or non-native species, intentionally or accidentally, may temporarily increase species diversity, however, dominance of exotic species would later lead to decline in native populations.

Monitoring of the lake and riverine fishery undertaken by this study found that catches of the gobies, *pijanga* and *bugwan* declined by almost 40% in less than a decade since Galicia and Lopez (1990) reported annual production of 225.9 tons in 1997-98 by baling alone. This highly efficient gear, which has been banned from the lake by most LGUs, still landed most of the goby (50.4%) at 19.5 tons in Mainit where the gear is still operated.

### **4.2 Degrading Environmental Quality**

The members of the Lake Mainit Development Alliance must take the issue of mining and its adverse effects on the environmental quality of the lake, rivers, and Butuan Bay more seriously than ever. A very recent development in the proliferation of mining in the Lake and environs is the approval of mining exploration for the Agata North Nickel Laterite in Santiago. Agusan del Norte by the Mindoro Resources project Ltd (http//www.mindoro.com). The project has an exploration target of 30-40 million wet metric tons (WMT) of laterite known to contain 0.9 to 1.5% nickel and 18 to 28% iron and considers on-site processing. Small scale gold panning activities are on-going along E. Morgado-La Paz areas and parts of Alegria and Kitcharao. Large-scale earth movement has its associated effect of siltation of coastal and river waters as already experienced in many parts of mineral-rich Caraga region. LMDA must commit to implement the Environmental Management Plan for the five ecological zones of the Lake Mainit watershed in order to ensure sustainable economic and ecological development in the region.

### 4.3 Management of Commercially Important Stocks

The littoral zone of Lake Mainit plays a very significant role in the production of commercially important fishes. The littoral zone supplies food for almost all the commercially important fishes such as tilapia, carp, mudfish, catfish, *bugwan* and *pijanga*, except for the *pijanga lawodnon* that are found on the edge of the deep scattering layer of the lake. Protection of the littoral zone as an important habitat for fish becomes even more critical in view of the impending establishment of a mini-hydroelectric plant near Jabonga. The proposed project is expected to cause a considerable drawdown of the lake's water level – a move that can threaten littoral environments in Lake Mainit.

The *bugwan* and *pijanga* have high percentage of gravid or spawning stages during January to April, peaking in February which coincide with the flood period or *guob*. A closed season for the fishing of bugwan and pijanga is recommended at least in the month of February of each year to protect the spawning stock of these fish, and thus, ensure successful recruitment of young fish to sustain the fishery. Observations show that Mainit and Jabonga are favored for *pijanga* breeding as there are extensive areas that are most covered with sand (Mainit) and gravel (Jabonga). *Bugwan* breeding can be observed throughout the lakeshore areas with muddy substrates. Establishment of protected areas within the lake for these resources would be most appropriate.

The LMDA and BFAR should also take a strong stand against potential impacts of introducing exotic species in the lake. Next to the native gobies, introduced tilapia, carp, and Thai catfish have become the dominant fish resources in the lake. Many inland waters in the Philippines, including Lake Mainit, are now facing a new threat: that of culture of the irridiscent catfish *Pangasius spp* being promoted by BFAR, DTI and giant feed corporations. Generally, native fishes in Lake Mainit do not grow to large sizes, thus an introduction of large fish such as *Pangasius* (that may grow to 50 kg) may have an adverse effect on the native fish populations as there are no predators on fish of such large size.

#### 4.4 Impacts of Intervention Programs

Numerous intervention programs introduced into the lakeshore communities have barely made a dent in the complex ecological and socio-economic situation around the lake. On the other hand, there is need to undertake a more detailed analysis of the impacts of all these intervention programs on the economy and quality of life of local communities. Determination of the positive or negative impacts of the numerous interventions implemented in the lake and environs is important in evaluating the efficacy of programs, and in finding ways to improve future implementation. From the donor or sponsor's perspective, impact evaluation would determine if the amount of funding expended on the program is commensurate with the results or outcome.

The municipalities around the lake have responded to these problems by passing ordinances to protect and rehabilitate the lake's resources, however, while some LGUs seem to be vigilant in policy implementation others seem to have weak or negligent governance. For instance, members of the Lake Mainit Development Authority (LMDA) have implemented the ban of illegal or destructive gears such as beach seine or *baling*, but the municipality of Mainit is yet to declare this gear illegal in Lake Mainit by 2009. *Baling* is operated as a drag seine with fine mesh net and therefore not selective, catching juveniles along with the adult fish. The continued use of this gear would reduce the juvenile fish population and threaten the sustainability of fisheries resources in the lake.

#### 4.5 Recommendations for Sustainable Fisheries Management

As an inland water body, Lake Mainit is a shared resource of the municipalities fringing it – but with a limited area and unregulated fishing effort, the lake resources can be easily depleted. There is a need for the municipalities surrounding the lake to share the responsibility of protecting it and ensuring its sustainability for future generations of fishers. The Fisheries Code of the Philippines in 1998 (RA 8550) has mandated certain mechanisms to regulate access in municipal fishing grounds, including registry of municipal fisherfolk, coding of vessels, and establishment of closed areas and seasons, whenever appropriate.

A sustainable fisheries management program must consider ways to improve the social and economic status of the fisherfolk, such as improved fishing technology, credit support to increase capital, and capacity training and extension for alternative livelihood sources. On the other hand, these interventions must be balanced with the goal of regulating fishing effort and reducing pressure of the fragile fishery resources of the lake.

A preliminary planning workshop conducted on October 23, 2008 generated the following suggested activities for sustainable fishery production and improved living conditions of the fisherfolk in Lake Mainit and its associated river systems:

1. Establishment of closed season and protected areas to protect spawning of the most important fish resources of the lake, *pijanga* and *bugwan*. Results of this study indicate that the best time for the "no fishing period" would be the months of January to April (peak of gravid goby), specifically one week after the full moon or third quarter lunar period. Recommended areas for "no fishing zone" or *pijanga* protected zones are the sandy littoral areas of Mainit and Jabonga.

- 2. Regulate fishing effort through regular (annual) fisherfolk, boat, and gear registration. This task can be assigned to the Barangay Council and its Secretary in coordination with the Municipal Treasurer's office.
- 3. Impose municipal ordinances that ban fine mesh nets and other destructive fishing gears, such as *baling* from Mainit, Surigao del Norte.
- 4. Activation and strengthening of fishermen's associations and co-operatives to enable them to undertake resource management activities.
- 5. Establishment of land-based income-generating activities to alleviate fishers' income and reduce pressure on the lake's fishery resources.
- 6. Implement research and development (R&D) program to cover ecological monitoring to update limnological data, monitoring of water quality, fish stock assessment, and primary productivity of the lake.
- 7. Technical assistance on sustainable methods of upland farming to protect the watershed areas.
- 8. Fish stock enhancement through seeding, fish pen/cage culture, establishment and maintenance of fish sanctuaries and other rehabilitation strategies.
- 9. Regulate aquaculture activities, stop the practice of introducing exotic species for aquaculture, and actively prevent entry of invasive alien species (e.g. janitor fish, new strains of catfish, etc.)
- 10. Capacity building of resource management bodies (FARMC, *Bantay Dagat*) and LGU staff through training in CRM, sustainable fisheries management, fish sanctuary monitoring and other technical skills development. The training in Sustainable Fisheries Management in the Context of the Code of Conduct for Responsible Fisheries (CCRF), jointly sponsored by IFAD-NMCIREMP, PCAMRD-DOST, LMDA and MSU Naawan Foundation, Inc., is an important step in this direction.

Perhaps the brightest prospect of a sustainable management program for Lake Mainit is the existence of an active alliance, the LMDA, that can pool the resources of member LGUs into a cohesive and collective effort of natural resource management. The role of LMDA as an alliance of local government units is crucial to the successful implementation of all resource and environmental management programs for Lake Mainit and its associated river systems. Integrating fisheries management to the Lake Mainit development agenda is an important step in implementing a truly holistic, integrated approach to addressing issues on declining fish catch, multiple resource use conflicts, degrading environmental quality, and low incomes of fishing communities.

### References

- Abrea, M.K.Y. 2003. The Molluscs of Lake Mainit, Mindanao, Philippines. Undergraduate Thesis, B.S. Biology (Zoology), Department of Biological Sciences, MSU-Iligan Institute of Technology.
- Aguilar, G. 1990. Comparative survey of hull forms of indigenous fishing crafts. University of the Philippines in the Visayas, College of Fisheries, Institute of Marine Fisheries and Oceanology. Tech. Rep. No. 11. 120 p.

Allen, K.R. 1938. Some observations on the biology of trout in Windermere. J. Anim Ecol. 7:333-349

- Allen, K.R. 1969. Application of the Bertalanffy growth equation to problems of fisheries management: a review. Journal Fisheries Research Board of Canada. **26**(9):2267-2281
- Balayut, E. A. 1983. Stocking and introduction of fish in lakes and reservoirs in the ASEAN countries. FAO Fish. Tech. Pap., (236):82 p.
- Beverton, R.J.H. and S.J. Holt. 1957. On the dynamics of exploited fish populations. Fish Invest. Minist. Agric. Fish Food G.B. (2 Sea Fish). 19, 533 p.
- Galicia A. M. and Lopez N. A. 2000. The Biology and Fishery of Indigenous Gobies of Mainit Lake, Philippines. Paper presented at the International Workshop on "Reservoir and Culture-Based: Biology and Management", Maruay Garden Hotel, Bangkok, Thailand 15 to 18 February, 2000.
- Gracia, D. M. 1981. Report on the hydrobiological survey and inventory of aquatic resources of Lake Mainit, Mindanao Island. Terminal report.
- FAO Species Identification Guide for Fishery Purposes. 1998-2001. The Living Marine Resources of the Western Central Pacific. Food and Agriculture Organization of the United Nations, Rome, Vols. 1-6.
- Lake Mainit Development Alliance. 2005. Lake Mainit Fisheries Resource Assessment: Preliminary Investigation Report. 137pp.
- Lake Mainit Development Alliance. (undated). Environmental Management Plan. Final Draft Document. Project Management Office, Kitcharao, Agusan del Norte.
- Lewis, W. M., Jr. 1973. A limnological survey of Lake Mainit, Philippines. Int. Rev. Gesamt. Hydrobiol. 58(6): 801-18.
- Kharat, S. S, Y. K. Khillare and Neelesh Dahanukar. 2008. Allometric Scaling In Growth And Reproduction Of A Freshwater Loach *Nemacheilus Mooreh* (Sykes, 1839) Electronic Journal of Ichthyology April, 2008 1: 8-17
- Mercene, E. C. 1997. Freshwater fishes of the Philippines, p. 81-106 In: R. D. Guerrero III, A. Tisico-Calpe and L. C. Darvin (eds.). Aquatic Biology Research and Development in the Philippines, PCAMRD, Los Baños, Laguna, 143 p.
- Moyle, P.B. and J.J. Cech Jr. 1982. Fishes, an Introduction to Ichthyology. Prentice Hall, Inc., Englewood Cliffs, N.J. pp 3-10.
- Motoh, H. 1980. Traditional devices and gears for collecting fry of "sugpo" giant tiger prawn, Penaeus monodon in the Philippines. SEAFDEC Tech. Rep. No. 4. 17 p.
- Olifernes, EC, JB Araos, and DD. Mallonga (undated). Socio-Economic Status of Fishing Communities in the Lake Mainit Municipalities, Northern Mindanao Region.
- Pauly, D., Small, M., Vore, R. and M.L.D. Palomares. 1990. Use of morphoedaphic index in the fisheries of Lake Mainit, Philippines. Hirano, R. and I. Hanyu (eds). The Second Asian Fisheries Forum. Manila, Philippines. Asian Fisheries Society. 990p.
- Ricker, W.E. 1968. Methods for assessment of fish production in freshwaters. International Biological Programme No. 3, Blackwell Scientific Publications, London. 313 p
- Sparre, P. and S. Venema. 1982. Introduction to fish stock assessment. Part I-Manual. FAO Fish.Tech.Pap. 306/1.
- Winterton, S. and Scher, J., 2007. *Aquarium and Pond Plants of the World, Edition 2.0*, Lucid v. 3.4, CD-ROM, USDA/APHIS/PPQ Center for Plant Health Science and Technology, North Carolina State University, and California Department of Food and Agriculture.

Appendix 1. Description of fishing gears in Lake Mainit.



Gear Specifications Materials Stainless, 4 pointed barbed blades Length of the blade: 20 cm Handle: Bamboo, L=1.5 m, diameter: 1.5 cm

Accessories: Search light

**Description:** Instrument is provided with pointed barbed blades which are not detachable from handle or shaft. The entire implement is thrown by hand at an individual fish.

**Operation:** The gear is operated during night time with the use of a search light. A non-motorized boat is paddled to find fish with the aid of the light. Once the fish is caught by the powerful light beam it becomes motionless and the harpoon is thrown at the fish. Then, it is retrieved and the fish is removed from the blade. The boat will then move on looking for another fish to catch.



**Gear Specifications** Materials Iron rod, diameter= 5 mm, L=0.6-1.0 m Handle Aluminum/GI tube, L= 12 cm Googles bamboo and glass **Description:** Spear fishing in the area is locally called "pana". This type of fishing uses a spear, a gear having a sharp pointed heart at the end of a long shaft which is thrown at a single fish at a time.

**Operation:** Time of fishing depends on the weather and visibility of the water. The spear is hand-carried underwater by a fisher with a diving mask. Spear fishing is a daytime activity where it is operated at depths ranging from 1-7 meters, usually along the periphery of aquatic plant or vegetation. Some fishers use a compressor in spear fishing in order to lengthen their stay underwater.



**Operation:** In its operation, the net is set at the deeper part of the lake and i dragged along the sandy and muddy bottom toward the littoral zone in a semi circle, then pulled towards the lakeshore by ten or more people. A fisher on board a non-motorized boat also helps to drag the net towards the lakeshore with the use of a wooden winch. Gathering of the catch is done in the lakeshore.


### Fish Trap for Tilapia (Timing)



**Gear Specifications** Frames: Chicken wire, ms= 2.75 cm Dimension, L= 45 cm, W= 45 cm, H= 20 cm Float: Stvrofoam as marker

Float: Styrofoam as marker Sinker: Stone Retrieving line: Mononylon # 80 Setting Time: 12 – 24 hours **Description:** Fish traps used in Lake Mainit are classified as small traps measuring 45 cm long, 45 cm wide and 20 cm in height. They are intended for catching tilapia. The gear has 2 entrances with 2 pointed funnels which prevent the escape of the fish after entering the trap.

**Operation:** The number of traps to be set range from 10 to 20 units. The 10 units per fisher is adopted at Mansayao, Mainit Surigao del Norte while 20 units are operated at E. Morgado, Santiago, Agusan del Norte. The trap frames are painted black. The traps are provided with stone weights at the corners during operation. Baits are not needed. The retrieval of the traps with the catch is by hooking the line, or the trap itself. Removal of the catch is through an opening located at both sides.



**Description:** This is a tubular trap made either of bamboo (with two (2) nonreturn valves on each end) and plastic (one non-return valve at one end). The dimensions are 32 cm long for the plastic and 36 cm long for the bamboo. They have the same diameter of 10 cm. The traps are tied to a common line at an interval of 1.6 m for the plastic and 3.2 for the bamboo. Plastic traps are found in Mansayao, Mainit, Surigao del Norte and San Roque, Ktcharao, Agusan del Norte while the bamboo traps are operated throughout Lake Mainit.

board and then it will be prepared and readied for the next setting.



Net Mononylon #4 Ms= 15 cm; 10 cm Ms= 2,500 m Depth 8 m Rope : Floatline Polyethelene rope #5 Sinkerline Mononylon #100

Accessories: Float Plastic gallon 30 m interval Sinker Lead, cylindrical (10g) Interval: 30 m **Description:** There is a variation as to the length of the net and mesh size used by the fishers around Lake Mainit. The longest net for carp (6,000 m) was found in San Roque, Kitcharao, Agusan del Norte where its mesh size is the smallest (10 cm) compared to other areas like Jabonga, Mainit and Alegria where they are using the 15-cm mesh. The depth of the net (8 meters) is uniform throughout all the areas.

**Operation:** During daytime, the fishers will roam around the Lake scouting for schools of carp feeding at the surface of the water. As soon as they spot such school they will go nearer, then the net is set at 6:00 pm until 6:00 am the following day. The soaking time of the net is 12 hours. At 6:00 am, the net is hauled by pulling it up slowly and placed on board. The fishers will rush to the middleman after hauling to dispose their catch at higher market prices.



Gear Specifications Net Mononylon # 4, L=100-400 m ms= 4 cm Depth, 2 m Float Rubber Sinker Lead Buoy Plastic container or bamboo **Description:** Drift gill net is made of 100-400 meter long monofilament nylon net with a width of 2 meters which is equivalent to 50 meshes. This is similar to set gillnet in method of construction and differs only in its operation. This type of gill net is only found and operated in Kalinawan River particularly in the station of Tubay, Agusan del Norte.

**Operation:** This is operated during daytime allowing it to drift along one foot from the water surface. The catch is hauled by pulling the net slowly on board. The removal of catch is done at the homeport. The setting time of this net is 2-3 hours a day. This type of fishing is intended for catching a target fish especially pelagic fishes that often school together at the surface of the water.

## Simple Hook and Line (Bingwit/Pasol)



## Gear Specifications

Mainline Mononylon # 6, L = 10 m Sinker: Lead (cylindrical) 100g

Secondary line Mononylon # 4, L = 6 cm Swivel: Small (1 pc) J-type, # 571, 5 pcs Spread: 1.0 cm, Interval: 20 cm **Description:** Simple hook and lines are known as "*bingwif*" or "*pasof*", a single vertical line carrying five barbed hooks. Other gear components are the main line, branch line, swivel and lead sinker. This kind of fishing requires constant attention. This is used for catching "*pedianga*", "*buguan*" and "*tilapia*."

**Operation:** This is usually operated along Lake shoreline and along kalinawan river. Bait used is either crab meat or filamentous algae. It is used to catch fish dwelling in midwater and near/on the Lake bottom. It worked by simply dropping it into the water and waiting for the fish to bite (Placia 1999). Once the fish will bite the bait, the mainline is jerked so that the mouth of the fish would be hooked. Hauling of the catch is done by pulling it up into the boat. It is usually operated during daytime for 4 hours.



Scoop Net (Sarap)



Gear Specifications Materials Bamboo, diameter: 1.0 cm Semi-circular in form, diameter: 1.5 m Net: fine-meshed or screen Handle Wood **Description:** A semi-circular net with a handle for catching small shrimp or "isik" that schools at the surface of the water.

**Operation:** The boat is moved around looking for a school of fish and shrimp at the surface of the water. The capture of fish is effected by a brailing or dipping action.

### Multiple Handline (Buldos)



# **Gear Specifications** Mainline Mononylon # 8, L = 60 m Sinker Steel, 1.

ne Mononylon # 8, L = 60 m Sinker Steel, 1.5x 9 cm Swivel: Small (1 pc)

Secondary line: Mononylon #4, L = 6 cm

- Hook J-type, #571, 240 pcs, Fishing time Early morning till noon Spread: 1.0 cm, Interval: 20 cm
- Spool Bamboo, 10x10 cm

**Description:** Multiple handlines is made of a single vertical line with a series of small barbed hooks attached to it by spreaders at regular interval. It is locally known as "*buldos* "in San Roque, Kitcharao, Agusan del Norte and is used for catching goby or "*pedianga*."

**Operation:** Fishing operation is from early morning at sunrise up to 12:00 noon. The hooks are baited and lowered at desired depths and a jerking motion is done to lure the fish to take the bait. A crystallite cloth is also used as artificial bait.



|     | Monomylon $\#50.1$ = 1000 m                   | Sinker       | Stone (3 ncs)        |
|-----|---|--------------|----------------------|
| 1   |   |              | Weight=1.0 kg        |
| 2   | fononylon $\#50$ , L = 1 m                    | Bouy         | Plastic gallon       |
| 구 년 | J-type, # 556,900 pcs<br>Interval: 1.5 m      | Setting time | 11 hours (4pm – 5am) |
| Ă   | Polyethylene rope $\#6$ , L = depth dependent | dependent    |                      |

**Description:** This is a longline without a fixed attachment to the bottom and is free to drift with the current. It consists of a mainline made of mononylon # 50 with attached vertical secondary line of mononylon # 50 equally spaced at 1.5 m interval. Each secondary line is tied with barbed J-type hook and is baited with raw fish or crab.

**Operation:** The hooks are baited either with raw fish or crab. The bait preference is solely determined by the availability of cheap and readily available species. The most common bait in the lake is goby. The gear is set either at dusk or dawn at the shallow or deeper part of the Lake. When the gear is set at the shallow part of the Lake, it is expected that mudfish are caught or at the deeper part, eel are caught. A square box is used for the stacking the gear. The gear is set by dropping slowly the mainline to the lake bottom and is hauled by means of pulling it up and simultaneously removing the catch. The mainline is placed directly in the square box while continuously pulling the gear.



### Dumpil



DUMPIL

Net (fine-meshed); square form, height, 5 meters Scoop net for scoping the catch Split bamboo for framing the guiding barriers Bamboo; for structural posts


Description

Mononylon #80 for tying

It is a funnel shaped structure made of bamboo for the entry of fishes. At the base of the structure, a net in a square form was placed for entrapment of fishes.

### Operation

It is set in weeded areas around the lake and is very effective during flood season where the water level is high particularly from December to February. Most catch are *pijanga* and tilapia.



# Gear Specifications

Scoop net 24 hours Cod-end diameter=2 m ms= 3 cm L= 100 m, ms=3 cm Accessories diameter= 2.5 cm Setting time Knotless net, ms=3 cm diameter= 2.5 m ms=3 cm Bamboo weirs ms= 3 cm 2nd playground Guiding barrier 1st playground Materials

**Description**; The fish corral is a semi-permanent gear consisting of a guiding barrier (leader), two playgrounds and a cod-end. The design allows the fish to be directed into the cod-end. The guiding barrier is usually positioned perpendicular to the shore and the entrance faces the current at ebb tide. It guides the fish into the playground which is a heart-shaped enclosure constructed of bamboo weirs reinforced with knotless nettings and fixed with 3 cm mesh size net.

**Operation:** Most fish corral units are set perpendicular to the shore while others are parallel to the shore especially in the tidal flat of Jabonga, Agusan del Norte. the cod-end entrance. The fisher uses a scoop net for brailing out the catch the catch from the cod-end. After hauling, the cod-end entrance is opened for the timed with marketing hours. The retrieval of the catch starts with the closing of Catch retrieval is done on a daily basis particularly in the early hours of the day next setting time.



# **FISH SHELTER OR TABON**

Gear specifications

Wood or bamboo: for posting the structure Net; fine meshed for framing the structure Mononylon: for tying the frame

### Description

The fish shelter is made out of a group of water lilies drifting along the river where it is barred by sticks to stop them from drifting and likewise stay permanently in a place. The fishers will observe such group of lilies in 1-3 days if there are bubbles coming from the bottom. This is a sign of the presence of fish sheltering on the lilies. When this happens the four corners of the aggregation will be posted by bamboos and framed with the net.

### Operation

The gear is operated in Kalinawan river where it is intended for sheltering carps. The fishers would apply feeds to sheltered fish until the schedule for catching. Fishers will then dive into the water to collect the fish in the enclosed area with the use of a scoop net or spear gun.

## Set Gill Net for Gourami (Pukot)

### Gear Specifications Net Mononylon #2 Accessories

- Rope
  - Floatline Mononylon #40 Bouy Plastic bottle, 2 pcs Polyethelene rope #2 Sinkerline Mononylon #40, Polyethelene #2

**Description:** This type of gill net is only found at E. Morgado, Santiago, Agusan del Norte. It is made up of 60 meter long mononylon net with a depth of 1.6 meters, rubber floats, lead sinkers and plastic bottles as bouys. Its construction is the same as that of the set gill net for goby.

**Operation:** The net is set along Kalinawan River for 2-4 hours with the use of a non-motorized boat during daytime. After setting the net, the fisher will paddle the boat to its homeport to wait for about 4 hours. The net is hauled by pulling it slowly onto the boat and brought to the homeport where catch are being removed

Set Gill Net for Tilapia (Pukot)

Set Gill Net for Goby (Pukot)

## Gear Specifications

|                     | Ms = 8 cm; 6 cm; | Float: Rubber (slippers) at 1m interval |            | Sinker                        |                            |                  |      | Bouy                                     |                 |                                    |
|---------------------|------------------|---|------------|-------------------------------|----------------------------|------------------|------|--|-----------------|------------------------------------|
|                     | Accessories      | Float: Rubber (sli                      |            | 0 m; 300 m                    | E                          |                  |      | rope #4 (doubled)                        |                 | 00 (doubled)                       |
| deal opecifications | Mononylon #2     |   | ons        | Length 1000 m; 1,500 m; 300 m | Lead (5 g) Interval: 60 cm | Depth 1 m; 2.5 m |      | Floatline Polyethelene rope #4 (doubled) | Plastic bottles | Sinkerline Mononylon #90 (doubled) |
| מכיו טר             | Net              | 5 cm                                    | Dimensions |                               |                            |                  | Rope |  |                 |                                    |

Kitcharao, Agusan del Norte while the 5-cm mesh are found in Alegria. Surigao del Norte where the length of the net is the shortest (300 m) and the depth of **Description:** Set gill net for catching tilapia in Lake Mainit has three different mesh sizes (8, 6 & 5 cm mesh). Its length varies from 300 to 1,500 m and its depth from 1 to 2.5 meter. The 8 and 6-cm mesh set gill nets are used in Tagbuyawan and Mansayao, Mainit, Surigao del Norte and San Roque, the net is the highest (2.5 m).

hours from 6:00 pm to 6:00 am the following day. The net is set perpendicular to the direction of the current. Hauling is done by pulling up the net which is placed on board slowly. Common catch of this net is the Bangkok Catfish and Set gill net for tilapia is operated during night time for 12 is observed in Tagbuyawan, Mainit, Surigao del Norte. Operation:

### Mononylon #2 Gear Specifications Net

| Z,500 m Deptn<br>Lead (5 g) cylinc | Length<br>Sinker | Jimensions: |
|------------------------------------|------------------|-------------|
| Float: Styrofoam                   |                  |             |

n/plastic bottle Interval: 100 m drical Interval: 30 cm 1.5 m Accessories Ms = 2 cm

Mononylon #60 (doubled) Float line Polyethele rope #5 Sinker line Rope

Description: There are four types of set gill net for goby used in Lake Mainit, the The 3.2-cm mesh is only found in E. Morgado, Santiago, Agusan del Norte where it is used for catching *gourami*. These types of gill nets are similar in construction and differ in length and height of the net. "pedianga" and "buguan", the 8-cm mesh for"tilapia" and the 15-cm mesh for carp. and the fourth type are common and dominant in lake and they are intended for 2-cm mesh, 3.2-cm mesh, 8-cm mesh and the 15-cm mesh. The first, the third catching specific fish species like the 2-cm mesh for catching goby, both

perpendicular to the direction of the current. Hauling of the net is done by pulling it Operation: The 2-cm mesh gill net is commonly known as 'pukot" in the area removed from the net and the fisherman can set the net again following same on board. In cases where only the catch is small, while hauling the fish are where it is set during daytime. The soak time is 4 hours. The net is set soaking time.

### **Bottom Set Longline** (Taan)

| Main line              | Mononylon #50, L = 1000 Sinker<br>m                          | Sinker               | Stone (3 pcs),                                     |
|------------------------|--|----------------------|--|
| Secondary line<br>Hook | <br>Mononylon #50, L = 1 m<br>J-type, # 556,900 pcs          | Bouy<br>Setting time | Weight=1.0 kg<br>Plastic gallon<br>11 hours (4pm – |
| Bouy line              | Interval: 1.5 m<br>Polyethylene rope #6, L = depth dependent | epth dependent       | 0diii)   |

Description: This is a longline without a fixed attachment to the bottom is free to drift with the current. It consists of a mainline made of mononylon # 50 with attached vertical secondary line of mononylon # 50 equally spaced at 1.5 m interval. Each secondary line is tied with a barbed J-type hook. **Operation:** The hooks are baited either with raw fish or crab. The bait preference is solely determined by the availability of cheap and readily available species. The most common bait is the goby. The gear is set either at dusk or dawn at the shallow or deeper part of the Lake. When the gear is set at the shallow part of the Lake, it is expected that mudfish are caught or at the deeper part, eel are caught. A square box is used for the stacking the gear. The gear is set by dropping slowly the mainline to the lake bottom and is hauled by means of pulling it up and simultaneously removing the catch. The mainline is placed directly in the square form box while continuously pulling the gear.

Materials Knotless Netting, L=50-100 m, Depth: 2 m Bamboos for posting Gear Specifications Scoop net ms= 2 cm

**Description:** Barrier net is found and operated only in Kalinawan River at Santiago, Agusan del Norte. It is made up of bamboos and knotless net. Bamboos are posted in a semi-circular formationenclosing a certain space of the river. The knotless net is used to cover all posted bamboos.

bamboos with knotless net near the presence of water lilies. The setting time is 4 The gear is operated at the river by enclosing the posted hours and the catch is slowly brailed by a scoop net, then placed in a nonmotorized boat or "*bandong*". Operation:

**Barrier Net** (Panira)

### PALAKSUHAN

## Gear specifications

Bamboo: for posting the two guiding barriers Rectangular structure covered with the net: dimension, width, 1 meter; height, 2 meters and length, 3 meters Mononylon: for tying and fixing the structure Guiding barriers: length, 8-10 meters

### Description

It is a simple structure found in Kalinawan river where it has a rectangular catching chamber with two guiding barriers set parallel to the river. This gear is a modified river trap designed to catch migrating eels.

### Operation

It is installed and operated in Kalinawan river where the incoming fishes will be guided by the barriers and trapped into the catching chamber. The catch will be hauled by the scoop net.

# **BARRIER NET OR MOSKET**

Net: fine meshed net used to cover the posted bamboos or sticks in the area reached by high tide.

### Description:

This is a fishing method wherein the lakeshore area reached by high tide is posted with bamboos covered with nets to trap the fishes that are carried by the high tide.

### Operation:

The net is wrapped around the posed bamboos during low tide. The catch is hauled or collected during low tide by handpicking the trapped fish in the net. The net is not removed but is left ready for the next fishing operation.

| Month  | Total<br>Recorded | Total No.<br>FLAs (N)* | Total No.<br>FLAs | No.<br>Fishing | No. Days<br>Monitored | Raising<br>Factor | Estimated<br>Total |
|--------|-------------------|------------------------|-------------------|----------------|-----------------------|-------------------|--------------------|
|        | Catch (kg)        |                        | monitored         | Days/Mo.       | (t)                   | (NT/nt)           | Landed             |
|        |                   |                        | (n)               | (T)            |                       |                   | Catch              |
|        |                   |                        |                   |                |                       |                   | (kg)               |
| Aug 07 | 20,733            | 32                     | 20                | 25             | 16                    | 2.47              | 51,298.59          |
| Sep 07 | 15,750            | 32                     | 20                | 25             | 15                    | 2.61              | 41,087.58          |
| Oct 07 | 15,691            | 32                     | 15                | 25             | 13                    | 4.10              | 64,375.14          |
| Nov 07 | 25,782            | 32                     | 18                | 25             | 18                    | 2.47              | 63,659.69          |
| Dec 07 | 14,488            | 32                     | 18                | 25             | 19                    | 2.34              | 33,890.08          |
| Jan 08 | 14,844            | 32                     | 16                | 25             | 18                    | 2.86              | 42,412.77          |
| Feb 08 | 15,161            | 32                     | 18                | 25             | 17                    | 2.67              | 40,428.40          |
| Mar 08 | 14,072            | 32                     | 17                | 25             | 16                    | 3.04              | 42,722.88          |
| Apr 08 | 23,674            | 32                     | 19                | 25             | 16                    | 2.58              | 61,027.67          |
| May 08 | 20,568            | 32                     | 23                | 25             | 18                    | 1.99              | 40,881.29          |
| Jun 08 | 20,822            | 32                     | 18                | 25             | 18                    | 2.54              | 52,881.35          |
| Jul 08 | 21,995            | 32                     | 18                | 25             | 18                    | 2.54              | 55,859.43          |
| Aug 08 | 21,724            | 32                     | 17                | 25             | 17                    | 2.74              | 59,552.20          |
| Sep 08 | 28,843            | 32                     | 18                | 25             | 18                    | 2.54              | 73,251.56          |
|        | 274148            |                        |                   | Total lan      | ded catch for 1       | 14 months         | 723,328.63         |
|        |                   |                        |                   |                | Average LC            | per month         | 51,666.33          |
|        |                   |                        |                   | Total a        | innual landed         |                   | 619,995.97         |
|        |                   |                        |                   | Total an       | nual landed ca        | tch (tons)        | 620.00             |
|        |                   |                        |                   | Percent (      | %) of 1981 ca         | tch levels        | 4.10               |

Appendix 2. Derivation of raising factors and total annual landed catch from Lake Mainit and Kalinawan River.

\*Number of FLAs based on data from LRPs per municipality

| Mainit        | Aug-07  | Sep07   | Oct-07  | Nov-07  | Dec-07  | Jan-08 | Feb-08  | Mar-08  | Apr-08   | May-08  | Jun-08  | Jul-08  | Aug-08      | Sep08    | Total    |
|---------------|---------|---------|---------|---------|---------|--------|---------|---------|----------|---------|---------|---------|-------------|----------|----------|
| Baling        | 2,361.5 | 3,048.5 | 1,583.8 | 4,109.0 | 1,589.0 |        | 3,060.3 | 1,171.0 | 6,259.0  | 5,258.0 | 5,595.0 | 3,695.0 | 3,689.1     | 6,591.2  | 48,010.3 |
| Bantak        |         |         |         |         |         |        | 6.0     | 28.0    | 119.0    | 87.0    | 143.0   | 145.0   | 155.0       | 249.7    | 932.7    |
| Bingwit       |         |         |         |         |         |        | 4.0     |         |          |         |         |         |             |          | 4.0      |
| Buldos        | 3.5     |         |         |         |         |        |         |         |          |         |         |         |             |          | 3.5      |
| Bungsod       | 13.0    |         |         |         |         |        |         |         |          |         |         |         |             |          | 13.0     |
| Dompil        |         |         |         |         |         |        |         |         |          |         |         | 13.0    |             |          | 13.0     |
| Kuryente      |         |         |         |         |         |        |         |         |          | 9.0     |         |         |             |          | 9.0      |
| Laya          | 25.0    |         |         |         |         |        |         |         |          |         |         |         |             |          | 25.0     |
| Lukay         | 13.5    |         |         |         |         |        |         |         |          |         |         |         |             |          | 13.5     |
| Palangre      |         |         |         |         |         |        |         |         | 44.0     |         |         |         |             |          | 44.0     |
| Pana          |         |         |         |         |         |        | 63.0    | 27.0    | 92.0     | 284.5   | 178.0   | 109.0   | 80.5        | 74.5     | 908.5    |
| Pukot-Pijanga |         |         |         |         |         |        |         |         |          |         | 72.0    |         |             |          | 72.0     |
| Pukot         | 626.5   | 801.0   | 390.0   | 2,214.0 | 1,376.0 |        | 1,618.0 | 1,283.0 | 5,171.0  | 2,734.0 | 3,405.2 | 2,603.9 | 2,915.0     | 3,206.5  | 28,344.0 |
| Sarap         |         |         |         |         |         |        |         | 76.0    | 157.0    | 88.0    | 86.0    | 166.0   | <u>99.0</u> | 137.5    | 809.5    |
| Skylab        |         |         |         |         |         |        |         |         |          |         |         | 18.0    |             |          | 18.0     |
| Taan          | 385.3   | 440.0   | 225.0   | 310.0   | 145.0   |        | 255.7   | 34.0    | 101.0    | 81.0    | 50.0    | 38.0    | 81.0        | 74.0     | 2,220.0  |
| Timing        |         |         |         | 35.0    |         |        |         |         | 20.0     |         |         |         |             |          | 55.0     |
| Timing/screen |         | 45.0    | 9.0     | 603.0   | 138.0   |        | 20.0    |         |          |         |         |         |             |          | 815.0    |
| Subtotal      | 3,428.2 | 4,334.5 | 2,207.8 | 7,271.0 | 3,248.0 |        | 5,027.0 | 2,619.0 | 11,963.0 | 8,541.5 | 9,529.2 | 6,787.9 | 7,019.6     | 10,333.4 | 82,310.0 |
|               |         |         |         |         |         |        |         |         |          |         |         |         |             |          |          |
| Alegria       | Aug-07  | Sep07   | Oct-07  | Nov-07  | Dec-07  | Jan-08 | Feb-08  | Mar-08  | Apr-08   | May-08  | Jun-08  | Jul-08  | Aug-08      | Sep08    | Total    |
| Bantak        | 17.1    | 1.0     |         |         |         |        |         |         | 94.0     | 159.0   | 162.0   | 2.0     | 206.0       | 274.0    | 915.1    |
| Bingwit       | 82.8    | 50.4    |         | 115.0   | 108.0   | 80.0   | 324.0   | 90.06   | 0.009    | 268.0   | 263.0   | 122.0   | 140.0       | 183.0    | 2,435.2  |
| Bungsod       |         |         |         |         |         |        |         |         |          |         | 58.0    | 16.0    | 94.0        | 128.0    | 296.0    |
| Pana          | 77.8    | 43.4    |         | 103.0   |         |        |         |         | 181.0    | 167.0   | 124.0   | 41.0    | 24.0        | 28.0     | 789.2    |
| Pukot         | 465.7   | 120.4   | 1,510.0 | 2,364.0 | 2,444.0 | 752.0  | 1,697.0 | 880.0   | 2,558.0  | 2,234.0 | 2,028.0 | 895.0   | 870.0       | 1,569.0  | 20,387.1 |
| Taan          |         |         |         |         |         |        |         |         | 3.0      |         |         |         |             |          | 3.0      |
| Timing        | 21.7    | 3.0     | 17.0    | 407.0   | 244.0   | 93.0   | 847.0   | 176.0   | 1,266.0  | 921.0   | 871.0   | 387.0   | 424.0       | 771.0    | 6,448.7  |
| Subtotal      | 665.1   | 218.2   | 1,527.0 | 2,989.0 | 2,796.0 | 925.0  | 2,868.0 | 1,146.0 | 4,711.0  | 3,749.0 | 3,538.0 | 1,463.0 | 1,758.0     | 2,953.0  | 31,306.3 |
|               |         |         |         |         |         |        |         |         |          |         |         |         |             |          |          |

Appendix 2. Total landed catch (kg) by gear type for all major landing stations monitored from August 2007 to September 2008.

| Kitcharao     | Aug-07   | Sep07   | Oct-07   | Nov-07   | Dec-07  | Jan-08  | Feb-08  | Mar-08  | Apr-08  | May-08  | Jun-08  | Jul-08  | Aug-08  | Sep08   | Total    |
|---------------|----------|---------|----------|----------|---------|---------|---------|---------|---------|---------|---------|---------|---------|---------|----------|
| Bantak        | 1,022.8  | 897.0   | 1,112.1  | 1,000.7  | 452.2   | 337.6   | 1,020.9 | 738.0   | 719.2   | 1,744.8 | 762.4   | 871.0   | 629.0   | 297.5   | 11,605.2 |
| Bingwit       |          | 14.3    | 105.7    | 122.9    | 33.1    | 109.3   | 5.1     | 4.7     | 43.9    | 41.5    | 46.6    | 58.1    | 55.1    | 22.3    | 662.6    |
| Bungsod       | 53.8     | 85.8    | 55.9     | 60.0     | 176.8   | 382.3   | 11.5    |         | 583.5   | 18.0    | 133.7   |         |         |         | 1,561.2  |
| Buso          | 967.7    | 1,152.7 | 849.7    |          |         | 12.4    |         |         |         |         |         |         |         |         | 2,982.5  |
| Laya          | 55.7     | 1,001.3 | 1,455.9  | 2,160.3  | 408.5   | 1,086.9 | 296.9   | 102.9   | 106.2   | 809.7   | 192.5   | 684.2   | 98.4    | 24.0    | 8,483.4  |
| Pana          | 1,492.7  | 197.3   | 1,529.6  | 931.6    | 438.8   | 542.3   | 1,055.1 | 668.0   | 876.9   | 1,362.7 | 1,228.4 | 1,597.0 | 1,596.5 | 1,608.8 | 15,125.6 |
| Pontak        |          | 2.0     |          |          |         |         |         |         |         |         |         |         |         |         | 2.0      |
| Pukot         | 4,392.0  | 2,882.3 | 4,163.1  | 5,953.6  | 2,476.4 | 2,010.0 | 1,213.4 | 791.4   | 939.1   | 1,820.6 | 514.1   | 2,326.5 | 4,880.0 | 4,349.2 | 38,711.7 |
| Sapang        | 12.7     |         | 46.0     |          |         |         |         |         |         |         |         |         |         |         | 58.7     |
| Sapyaw        |          | 417.6   | 138.8    | 17.3     | 17.8    | 23.0    |         |         |         | 12.3    |         |         |         |         | 626.8    |
| Sarap         | 3,456.0  | 27.9    | 559.2    | 500.9    |         | 123.4   | 283.0   | 10.9    |         | 46.7    | 29.0    |         | 21.0    |         | 5,058.0  |
| Taan          | 40.7     | 66.8    | 10.6     |          | 19.6    | 165.3   | 12.4    | 30.5    | 9.1     |         |         | 2.6     |         |         | 357.6    |
| Timing        |          |         |          | 122.7    | 90.3    | 506.5   | 399.4   | 221.8   |         |         |         |         | 1.8     |         | 1,342.5  |
| Subtotal      | 11,495.3 | 6,761.4 | 10,026.6 | 10,870.0 | 4,113.5 | 5,299.0 | 4,303.3 | 2,568.2 | 3,277.9 | 5,856.3 | 2,906.7 | 5,539.4 | 7,281.8 | 6,301.8 | 86,601.1 |
| Jabonga       | Aug-07   | Sep07   | Oct-07   | Nov-07   | Dec-07  | Jan-08  | Feb-08  | Mar-08  | Apr-08  | May-08  | Jun-08  | Jul-08  | Aug-08  | Sep08   | Total    |
| Baling        |          |         |          | 50.0     |         |         |         |         |         |         |         |         |         |         | 50.0     |
| Bantak        |          |         |          | 25.0     |         | 17.0    | 42.0    |         |         |         |         |         |         |         | 84.0     |
| Begjo/Pana    |          |         |          |          |         |         |         |         |         |         |         |         | 61.7    | 29.0    | 90.7     |
| Bingwit       |          |         |          |          |         |         |         |         | 3.0     |         |         |         |         |         | 3.0      |
| Buldos        |          |         |          |          |         |         |         |         | 5.0     |         |         | 67.3    | 207.0   | 33.3    | 312.6    |
| Bungsod       |          |         |          |          |         | 207.0   | 402.0   |         |         |         |         |         | 85.5    |         | 694.5    |
| Darak         |          |         |          |          | 4.0     |         |         |         |         |         |         |         |         |         | 4.0      |
| Dompil        |          |         |          |          | 10.0    | 70.0    | 50.0    |         |         |         |         |         |         | 7.0     | 137.0    |
| Laya          | 2,821.3  | 1,973.0 | 399.0    | 1,265.0  | 455.0   | 622.0   | 757.3   | 3,854.0 | 2,696.0 | 685.7   | 1,973.0 | 5,566.8 | 3,482.5 | 7,810.9 | 34,361.4 |
| Palangre      | 43.0     |         |          | 128.0    | 119.5   | 209.0   | 71.0    |         | 34.0    | 103.2   | 82.8    | 114.4   | 129.6   | 17.5    | 1,052.0  |
| Palutaw       |          |         |          |          | 70.0    |         |         |         |         |         |         |         |         |         | 70.0     |
| Pana          |          |         |          |          |         |         |         |         | 34.0    | 146.5   | 103.4   | 67.7    | 8.5     |         | 360.1    |
| Pukot         | 2,121.8  | 1,046.0 | 753.0    | 1,415.0  | 1,871.0 | 819.0   | 554.0   | 2,682.0 | 176.0   | 511.4   | 1,369.9 | 1,311.0 | 969.1   | 263.3   | 15,862.5 |
| Taan          | 131.0    |         |          | 257.0    | 95.0    | 199.0   | 107.5   | 150.0   | 53.5    | 78.9    | 141.2   | 229.6   | 201.0   | 39.6    | 1,683.3  |
| Timing/screen | 78.0     |         |          |          | 10.0    | 42.0    | 83.0    |         | 17.5    | 93.7    | 69.0    | 109.7   | 124.5   | 25.0    | 652.4    |
| Subtotal      | 5,195.1  | 3,019.0 | 1,152.0  | 3,140.0  | 2,634.5 | 2,185.0 | 2,066.8 | 6,686.0 | 3,019.0 | 1,619.4 | 3,739.3 | 7,466.5 | 5,269.4 | 8,225.6 | 55,417.5 |

| Bantak<br>Bungsod<br>Lombot | Aug-07 | Sep07 | Oct-07 | Nov-07 | Dec-07  | Jan-08  | Feb-08 | Mar-08 | Apr-08 | May-08 | Jun-08 | Jul-08 | Aug-08      | Sep08 | Total   |
|-----------------------------|--------|-------|--------|--------|---------|---------|--------|--------|--------|--------|--------|--------|-------------|-------|---------|
| Bungsod<br>Lambat           |        |       |        |        |         | 20.7    | 33.8   | 9.2    |        | 2.2    |        |        |             |       | 62.9    |
| l ambat                     | 3.0    | 7.5   |        | 101.3  | 18.2    | 223.5   | 21.1   | 17.6   | 8.8    |        |        |        | 5.0         |       | 406.0   |
| Lailivat                    | 20.0   | 29.0  | 105.5  | 12.0   |         |         |        | 12.5   |        | 274.3  | 96.0   | 22.4   |             |       | 571.7   |
| Palaksuhan                  |        | 16.0  |        |        |         |         |        |        |        |        |        |        |             |       | 16.0    |
| Pana                        |        | 11.0  | 10.4   | 34.7   | 26.1    | 4.3     |        |        |        | 26.5   |        |        |             | 33.0  | 146.0   |
| Pukot                       | 502.4  | 730.5 | 280.1  | 496.9  | 228.9   | 313.8   | 198.2  | 451.1  | 369.4  | 234.4  | 280.7  | 293.8  | <u>99.9</u> | 108.4 | 4,588.4 |
| Taan                        | 10.7   | 9.8   | 13.6   | 6.0    | 60.6    | 105.9   | 196.8  | 264.7  | 114.3  | 188.9  | 225.1  | 187.8  | 161.6       |       | 1,545.7 |
| Taan                        |        |       |        |        |         |         |        |        |        |        |        |        | 19.1        | 80.4  | 99.5    |
| Timing/screen               | 73.0   | 42.7  | 134.8  | 202.5  | 154.9   | 161.5   | 137.0  | 101.3  | 18.8   |        |        |        |             | 29.8  | 1,056.2 |
| Subtotal                    | 609.1  | 846.5 | 544.3  | 853.4  | 488.7   | 829.7   | 586.9  | 856.4  | 511.3  | 726.3  | 601.8  | 504.0  | 285.6       | 251.6 | 8,495.4 |
| Tubay                       | Aug-07 | Sep07 | Oct-07 | Nov-07 | Dec-07  | Jan-08  | Feb-08 | Mar-08 | Apr-08 | May-08 | Jun-08 | Jul-08 | Aug-08      | Sep08 | Total   |
| Bingwit                     | 33.6   | 134.2 | 15.0   | 14.3   | 10.1    |         |        |        |        |        | 122.4  | 190.5  |             |       | 520.0   |
| Mosket                      |        |       |        | 22.5   |         |         |        |        |        |        |        |        |             |       | 22.5    |
| Palangre                    | 4.3    |       |        |        |         |         |        |        |        |        |        |        |             |       | 4.3     |
| Pana                        | 12.7   | 55.9  | 8.4    |        |         |         |        |        | 87.6   | 27.8   |        |        |             |       | 192.3   |
| Pante-anod                  | 9.0    | 104.8 | 20.0   | 463.1  | 1,214.9 | 5,524.8 | 365.6  | 196.3  | 101.6  | 4.1    | 13.0   |        |             |       | 8,017.0 |
| Pante-taan                  |        | 35.1  | 19.5   |        |         |         |        |        | 2.2    | 44.1   | 43.0   | 10.5   |             |       | 154.4   |
| Pasol                       |        |       |        |        |         |         |        |        |        |        |        |        | 116.5       | 120.5 | 237.0   |
| Sin-sin                     |        | 12.0  | 18.0   |        |         |         |        |        |        |        |        |        |             |       | 30.0    |
| Taan                        |        |       |        |        |         |         |        |        |        |        |        |        |             | 40.5  | 40.5    |
| Subtotal                    | 59.6   | 342.0 | 80.9   | 499.8  | 1,225.0 | 5,524.8 | 365.6  | 196.3  | 191.4  | 76.0   | 178.4  | 201.0  | 116.5       | 161.0 | 9,218.0 |

20,733.2 15,750.2 15,691.4 25,782.2 14,488.0 14,844.5 15,160.7 14,071.9 23,673.7 20,568.4 20,822.0 21,994.7 21,724.1 28,842.8 274,147.7 TOTAL

| Appendix 5. Total lanced catch (kg) by species for all major landing stations monitored from August 2007 to September 2006. | . 1 0 la 1 la | anueu ca | ucn (kg) | Dy spec | les lot a | ll major | Ianumg  | stations |          |         | August 2 |         | epremoe | 1 2000.  |        |
|---|---------------|----------|----------|---------|-----------|----------|---------|----------|----------|---------|----------|---------|---------|----------|--------|
| Mainit  | Aug-07        | Sep07    | Oct-07   | Nov-07  | Dec-07    | Jan-08   | Feb-08  | Mar-08   | Apr-08   | May-08  | Jun-08   | Jul-08  | Aug-08  | Sep08    | Total  |
| Banak   | 12.0          |          |          |         |           |          |         |          |          |         |          |         |         |          | 12     |
| Bangkok   |               |          |          | 8.0     |           |          | 87.5    | 8.0      | 35.0     |         | 44.0     | 48.5    | 43.0    | 15.0     | 289    |
| Bolinao   | 8.3           |          |          |         |           |          |         |          |          |         |          |         |         |          | 8      |
| Bugwan  | 316.3         | 242.5    | 86.5     | 310.0   | 111.0     |          | 455.3   | 202.0    | 848.0    | 750.0   | 801.0    | 598.0   | 512.0   | 550.0    | 5,783  |
| Bungusan  |               |          | 72.5     |         |           |          |         |          |          |         |          |         |         |          | 73     |
| Carpa   | 147.2         | 92.0     | 146.0    | 7.0     |           |          | 53.0    |          | 82.0     | 30.0    | 2.0      | 43.0    | 143.2   | 394.4    | 1,140  |
| Gingaw  |               |          |          |         |           |          |         |          |          |         |          |         | 6.6     |          | 7      |
| Haluan  | 389.8         | 438.0    | 183.0    | 292.0   | 145.0     |          | 266.7   | 30.0     | 155.0    | 88.0    | 106.0    | 97.5    | 244.5   | 248.5    | 2,684  |
| lbis  | 0.2           |          |          |         |           |          |         |          |          |         |          |         |         |          | 0      |
| lge   | 13.5          |          |          |         |           |          |         |          |          |         |          |         |         |          | 14     |
| Isik  |               |          |          |         |           |          |         | 76.0     | 110.0    | 88.0    | 86.0     | 168.0   | 0.66    | 137.5    | 765    |
| Kasili  | 6.5           |          |          |         |           |          | 16.5    | 4.0      | 5.0      | 13.0    | 4.0      |         | 12.5    | 5.0      | 67     |
| Luyab   | 1,266.8       | 1,672.0  | 824.8    | 3,149.0 | 1,358.0   |          | 1,346.5 | 376.0    | 2,835.0  | 1,630.0 | 2,059.0  | 1,553.0 | 2,185.0 | 1,873.5  | 22,129 |
| Mudfish   |               |          |          |         |           |          |         | 16.0     |          |         |          |         |         |          | 16     |
| Olang   |               |          |          |         |           |          | 6.0     | 15.0     | 133.0    | 103.0   | 135.0    | 159.0   | 155.0   | 233.7    | 940    |
| pantat  | 3.0           | 2.0      | 8.0      |         |           |          |         | 6.0      |          |         |          |         |         |          | 19     |
| Pasayan   |               |          |          |         |           |          | 6.0     | 13.0     |          |         |          |         |         |          | 19     |
| Pijanga   | 793.3         | 1,492.0  | 772.0    | 2,469.0 | 1,255.0   |          | 2,320.5 | 1,765.0  | 7,369.0  | 5,400.0 | 6,093.0  | 3,978.9 | 3,343.3 | 7,069.6  | 44,120 |
| Saguyon   |               |          |          |         |           |          |         |          |          |         |          | 34.0    |         |          | 34     |
| Tilapia   | 471.5         | 396.0    | 118.0    | 1,036.0 | 376.0     |          | 473.0   | 108.0    | 391.0    | 439.5   | 261.0    | 141.0   | 274.5   | 315.5    | 4,801  |
| Subtotal  | 3,428.2       | 4,334.5  | 2,210.8  | 7,271.0 | 3,245.0   |          | 5,031.0 | 2,619.0  | 11,963.0 | 8,541.5 | 9,591.0  | 6,820.9 | 7,018.6 | 10,842.7 | 82,917 |

Appendix 3. Total landed catch (kg) by species for all major landing stations monitored from August 2007 to September 2008.

| Alegria   | Aug-07  | Sep07 | Oct-07  | Nov-07  | Dec-07  | Jan-08 | Feb-08  | Mar-08  | Apr-08  | May-08  | Jun-08  | Jul-08  | Aug-08  | Sep08   | Total  |
|-----------|---------|-------|---------|---------|---------|--------|---------|---------|---------|---------|---------|---------|---------|---------|--------|
| Banak     | 5.3     |       |         |         |         |        |         |         |         |         |         |         |         |         | 5      |
| Bangkok   |         |       |         | 10.0    | 3.0     |        |         |         |         |         |         |         |         |         | 13     |
| Bugwan    | 53.2    | 52.5  | 57.0    | 13.0    |         | 6.0    |         |         |         |         |         |         | 2.0     | 7.0     | 191    |
| Carpa     | 74.8    | 26.3  | 587.0   | 496.0   | 223.0   | 85.0   | 148.0   | 141.0   | 558.0   | 408.0   | 505.0   | 55.0    | 136.0   | 266.0   | 3,709  |
| Catfish   |         |       | 8.0     |         |         |        |         |         |         |         |         |         |         |         | 8      |
| Haluan    |         |       | 14.0    | 47.0    | 59.0    | 35.0   | 237.0   | 56.0    | 352.0   | 238.0   | 220.0   | 78.0    | 106.0   | 120.0   | 1,562  |
| Kasili    |         |       |         |         |         |        |         |         |         | 4.0     | 11.0    | 4.0     | 6.0     |         | 25     |
| Lipunan   |         |       |         |         |         |        | 57.0    | 34.0    |         |         |         |         |         |         | 91     |
| Olang     | 14.1    | 1.0   |         |         |         |        |         |         | 94.0    | 159.0   | 164.0   | 7.0     |         | 271.0   | 710    |
| Pantat    |         |       |         | 0.0     | 17.0    | 26.0   | 91.0    | 34.0    | 246.0   | 71.0    | 84.0    | 32.0    | 56.0    | 74.0    | 740    |
| Pijanga   | 137.2   | 51.2  | 112.0   | 61.0    | 10.0    | 11.0   | 11.0    |         | 4.0     | 4.0     | 17.0    | 6.0     | 18.0    | 24.0    | 466    |
| Shrimps   |         |       |         |         |         |        |         |         |         |         |         |         | 196.0   |         | 196    |
| Tilapia   | 380.6   | 87.3  | 935.0   | 2,385.0 | 2,492.0 | 770.0  | 2,288.0 | 881.0   | 3,457.0 | 2,865.0 | 2,700.0 | 1,282.0 | 1,247.0 | 2,191.0 | 23,961 |
| Subtotal  | 665.1   | 218.2 | 1,713.0 | 3,021.0 | 2,804.0 | 933.0  | 2,832.0 | 1,146.0 | 4,711.0 | 3,749.0 | 3,701.0 | 1,464.0 | 1,767.0 | 2,953.0 | 31,677 |
|           |         |       |         |         |         |        |         |         |         |         |         |         |         |         |        |
| Kitcharao | Aug-07  | Sep07 | Oct-07  | Nov-07  | Dec-07  | Jan-08 | Feb-08  | Mar-08  | Apr-08  | May-08  | Jun-08  | Jul-08  | Aug-08  | Sep08   | Total  |
| Agok-ok   | 22.5    |       |         |         |         |        |         |         |         |         |         |         |         |         | 23     |
| Alimango  |         |       |         |         |         | 7.8    |         |         |         |         |         |         |         |         | 8      |
| Banak     |         |       |         | 3.6     |         |        | 0.4     |         |         |         |         | 1.5     |         |         | 9      |
| Bangkok   | 10.0    | 11.8  | 59.2    | 1.3     | 20.2    | 9.9    | 17.6    | 18.8    | 1.5     | 41.7    |         |         |         |         | 189    |
| Bolinao   | 6.8     | 38.7  | 654.1   | 323.3   | 13.3    | 186.4  | 261.7   | 5.8     |         | 59.0    | 24.0    |         |         | 1.0     | 1,574  |
| Bugwan    | 631.8   | 74.5  | 160.3   | 210.6   | 27.5    | 94.1   | 136.8   | 106.2   | 117.4   | 23.5    | 97.8    | 240.0   | 457.7   | 132.2   | 2,510  |
| Carpa     | 528.8   | 655.5 | 1,520.9 | 1,323.7 | 16.8    | 98.1   | 2.0     |         | 38.3    | 4.2     | 18.9    |         | 24.3    | 9.3     | 4,241  |
| Gingaw    | 1.7     | 1.1   |         |         |         |        |         |         |         |         |         |         |         |         | с      |
| Haluan    | 81.8    | 107.3 | 52.0    | 2.8     | 6.1     | 91.7   | 36.0    | 27.1    | 4.1     | 225.2   | 199.5   | 152.5   | 263.3   | 290.3   | 1,540  |
| lge       | 5.0     | 96.3  | 96.3    | 133.3   | 22.1    | 7.0    | 80.0    | 96.5    | 27.5    | 9.6     |         | 1.0     |         |         | 575    |
| Isik      | 3,484.0 |       |         |         |         |        |         |         |         |         |         |         |         |         | 3,484  |
| Kagang    |         |       |         |         | 61.8    | 33.7   | 96.9    |         | 20.8    | 11.9    |         | 43.1    | 145.0   |         | 413    |

| Kasili   | 83.5     | 121.6   | 69.0    | 87.4     | 31.9    | 234.4   | 26.7    | 24.3    | 34.3    | 6.5     | 3.6     | 0.9     | 16.4    | 45.7    | 786    |
|----------|----------|---------|---------|----------|---------|---------|---------|---------|---------|---------|---------|---------|---------|---------|--------|
| Laya     |          | 9.9     |         |          |         |         |         |         |         |         | 5.0     |         |         |         | 12     |
| Luyab    | 107.2    | 745.3   | 845.0   | 733.3    | 152.2   | 122.7   | 222.1   | 211.5   | 211.2   | 774.4   | 324.8   | 242.6   | 184.4   | 12.4    | 4,889  |
| Olang    | 892.7    | 387.6   | 430.6   | 307.9    | 216.5   | 241.9   | 590.5   | 439.3   | 443.4   | 1,207.2 | 511.3   | 664.3   | 321.5   | 297.5   | 6,952  |
| pantat   | 1.5      |         |         | 2.0      |         | 33.5    |         |         |         | 0.7     |         |         |         |         | 38     |
| Pijanga  | 4,131.0  | 2,934.2 | 5,261.7 | 7,215.5  | 3,235.0 | 3,288.6 | 2,188.9 | 1,173.5 | 1,590.9 | 2,601.7 | 910.4   | 3,241.0 | 4,924.6 | 4,677.1 | 47,374 |
| Saguyon  | 2.0      | 822.7   | 84.7    | 200.7    | 4.5     | 8.4     | 16.2    | 5.1     |         |         |         |         | 17.0    |         | 1,161  |
| Shells   |          |         |         | 47.1     |         |         |         |         |         |         |         |         |         |         | 47     |
| Suso     |          |         | 27.8    | 5.0      |         | 17.4    | 45.6    |         |         |         |         |         |         |         | 96     |
| Tilapia  | 1,478.0  | 968.5   | 728.4   | 271.1    | 287.4   | 899.4   | 556.7   | 459.4   | 788.6   | 890.7   | 914.3   | 951.4   | 916.3   | 943.4   | 11,054 |
| Subtotal | 11,468.1 | 6,971.6 | 9,990.0 | 10,868.6 | 4,095.3 | 5,371.7 | 4,278.1 | 2,567.5 | 3,278.0 | 5,856.3 | 3,009.6 | 5,538.3 | 7,270.5 | 6,408.9 | 86,972 |
|          |          |         |         |          |         |         |         |         |         |         |         |         |         |         |        |
| Jabonga  | Aug-07   | Sep07   | Oct-07  | Nov-07   | Dec-07  | Jan-08  | Feb-08  | Mar-08  | Apr-08  | May-08  | Jun-08  | Jul-08  | Aug-08  | Sep08   | Total  |
| Bakoko   |          |         |         |          |         |         |         |         |         | 12.0    |         |         |         |         | 12     |
| Banak    |          |         |         |          | 7.0     | 26.0    | 33.0    |         | 11.5    |         | 1.0     |         |         |         | 79     |
| Bangkok  |          |         |         |          | 15.0    |         |         |         | 15.0    | 3.0     |         | 3.3     | 1.0     |         | 37     |
| Bayanak  |          |         |         |          |         |         |         |         |         |         |         |         |         | 6.0     | 9      |
| Bugwan   | 75.5     | 120.0   |         | 135.0    | 25.0    | 50.0    | 46.0    | 90.0    | 49.0    | 233.3   | 627.2   | 335.0   | 320.1   | 62.3    | 2,168  |
| Carpa    | 253.8    |         |         | 642.0    | 393.0   | 600.0   | 580.0   | 1,950.0 | 49.0    | 43.8    | 256.2   | 84.2    | 82.1    | 55.5    | 4,990  |
| Gabot    |          |         |         |          |         |         | 10.0    |         |         |         |         |         |         |         | 10     |
| Gurami   |          |         |         |          |         |         |         |         | 12.0    | 5.0     | 4.0     | 3.2     |         |         | 24     |
| Haluan   | 133.0    |         |         | 257.0    | 95.0    | 169.0   | 107.5   | 150.0   | 62.5    | 152.1   | 167.2   | 245.6   | 203.9   | 48.6    | 1,791  |
| Hito     |          |         |         | 96.0     |         |         |         |         |         |         | 14.7    | 2.0     | 6.0     |         | 119    |
| Kasili   |          |         |         |          | 10.0    | 137.0   | 75.0    |         |         | 6.2     | 18.0    |         |         |         | 246    |
| Kikilo   |          |         |         |          |         |         |         |         |         |         |         | 4.5     |         |         | 5      |
| Langob   |          |         |         |          |         |         | 12.0    |         |         |         |         |         |         |         | 12     |
| Luyab    |          |         |         |          |         |         |         |         | 15.0    | 9.0     | 5.0     |         |         |         | 29     |
| Olang    |          |         |         | 25.0     |         | 17.0    | 52.0    |         |         |         |         |         |         |         | 94     |
| Pegok    |          |         |         | 11.0     | 5.0     |         |         | 42.0    |         | 5.6     |         |         |         |         | 64     |
| Pijanga  | 3,540.8  | 2,926.0 | 1,152.0 | 1,599.0  | 1,887.5 | 941.0   | 923.3   | 3,899.0 | 2,720.0 | 755.7   | 1,953.0 | 5,656.0 | 3,764.9 | 7,844.2 | 39,562 |
| Tilapia  | 377.0    |         |         | 505.0    | 197.0   | 245.0   | 228.0   | 555.0   | 85.0    | 393.7   | 693.0   | 1,132.7 | 890.5   | 209.0   | 5,511  |
| Subtotal | 4,380.1  | 3,046.0 | 1,152.0 | 3,270.0  | 2,634.5 | 2,185.0 | 2,066.8 | 6,686.0 | 3,019.0 | 1,619.4 | 3,739.3 | 7,466.5 | 5,268.5 | 8,225.6 | 54,759 |

| Santiago | Aug-07 | Sep07 | Oct-07 | Nov-07 | Dec-07 | Jan-08 | Feb-08 | Mar-08 | Apr-08 | May-08 | Jun-08 | Jul-08 | Aug-08 | Sep08 | Total |
|----------|--------|-------|--------|--------|--------|--------|--------|--------|--------|--------|--------|--------|--------|-------|-------|
| Agok-ok  |        |       |        |        |        |        | 1.0    | 21.5   | 32.6   | 2.7    | 2.9    |        |        |       | 61    |
| bakang   |        |       |        |        |        | 4.5    | 5.0    | 2.7    |        | 0.5    |        |        |        |       | 13    |
| Banak    |        | 7.8   |        |        | 0.2    | 0.3    | 2.3    | 13.1   | 0.7    | 0.2    |        |        |        |       | 25    |
| Bangkok  | 20.3   | 5.7   |        | 6.0    | 2.2    | 10.0   | 38.5   | 36.2   | 7.5    | 1.2    | 10.5   |        |        |       | 138   |
| Сагр     |        |       |        |        |        |        |        |        |        |        |        |        | 24.9   | 49.5  | 74    |
| Сагра    | 52.4   | 92.3  | 82.7   | 466.3  | 170.0  | 398.9  | 94.3   | 150.0  | 36.0   | 355.4  | 131.7  | 85.3   |        |       | 2,115 |
| Durod    |        |       |        | 0.4    | 0.3    |        |        |        |        |        |        |        |        |       | -     |
| Gabot    |        |       |        | 12.0   | 16.2   |        | 11.9   |        |        |        | 3.5    |        |        |       | 44    |
| Gingaw   | 3.0    | 4.0   |        |        |        |        |        |        |        |        |        |        |        |       | 7     |
| Gisaw    |        |       | 3.0    |        |        |        |        |        |        |        |        |        |        |       | ო     |
| Gurami   | 19.3   |       |        |        |        |        |        | 11.3   | 24.6   | 3.0    | 3.6    |        |        |       | 62    |
| Haluan   | 101.2  | 44.2  | 33.4   | 79.1   | 105.9  | 197.7  | 222.9  | 384.9  | 204.1  | 247.5  | 289.6  | 184.8  | 176.7  | 81.9  | 2,354 |
| Ibis     | 0.5    |       |        |        |        |        |        |        |        |        |        |        |        |       | -     |
| Kasili   | 0.6    | 16.0  | 2.1    | 2.2    | 2.5    | 1.1    | 1.4    | 1.1    | 0.4    | 1.0    |        |        |        |       | 28    |
| Kikilo   |        | 1.3   |        |        |        | 0.5    |        |        |        |        |        |        |        |       | 2     |
| Langob   |        | 0.8   |        |        |        |        |        |        |        |        |        |        |        |       | -     |
| pantat   | 21.2   | 58.3  | 2.0    | 34.6   | 20.0   | 63.9   | 3.3    | 16.1   | 1.2    |        |        | 4.2    |        |       | 225   |
| shrimps  |        |       |        |        |        | 20.7   | 59.4   | 48.9   | 24.9   | 2.0    |        |        |        |       | 156   |
| Tilapia  | 512.5  | 607.6 | 421.6  | 251.2  | 167.0  | 132.4  | 147.3  | 171.4  | 179.3  | 112.8  | 161.0  | 229.7  | 81.5   | 120.2 | 3,295 |
| Subtotal | 731.0  | 838.0 | 544.7  | 851.8  | 484.3  | 830.0  | 587.3  | 857.1  | 511.3  | 726.3  | 602.8  | 504.0  | 283.1  | 251.6 | 8,603 |
|          |        |       |        |        |        |        |        |        |        |        |        |        |        |       |       |

| Tubay                | Aug-07   | Sep07                      | Oct-07   | Nov-07   | Dec-07   | Jan-08   | Feb-08   | Mar-08   | Apr-08   | May-08   | Jun-08   | Jul-08   | Aug-08   | Sep08    | Total     |
|----------------------|----------|----------------------------|----------|----------|----------|----------|----------|----------|----------|----------|----------|----------|----------|----------|-----------|
| Ahaan                | 2.0      | 9.6                        |          |          |          |          |          |          |          |          | 4.8      |          | 4.5      | 20.1     | 41.0      |
| Asohos               |          | 5.6                        | 3.5      | 0.3      |          |          |          |          |          | 0.7      | 6.9      | 21.0     | 7.8      | 10.3     | 56.0      |
| Bakoko               |          |                            |          |          |          |          |          |          | 1.7      | 1.3      |          |          |          |          | 3.0       |
| Banak                |          |                            |          | 15.5     |          |          | 18.6     | 1.9      |          |          |          |          |          |          | 36.0      |
| Bangus               |          |                            |          |          |          |          |          | 5.3      |          |          |          |          |          |          | 5.3       |
| Bilbigan             |          | 24.7                       |          | 2.7      |          |          |          |          |          |          |          |          |          |          | 27.4      |
| Bugaong              | 8.8      | 22.7                       | 22.0     | 0.6      |          |          |          |          |          | 14.8     | 58.2     | 67.3     | 51.0     | 38.1     | 283.4     |
| Bugok                | 0.7      |                            |          |          |          |          |          |          |          |          | 7.3      | 11.2     |          |          | 19.2      |
| Bul-a                |          |                            |          |          |          | 3.2      |          |          |          |          |          |          |          |          | 3.2       |
| Buras                | 32.0     | 145.0                      | 15.0     |          |          |          |          |          |          |          |          |          |          |          | 192.0     |
| Carpa                | 2.0      | 23.1                       | 27.9     |          |          |          |          |          | 67.5     | 21.8     | 56.0     | 28.3     |          | 49.4     | 275.9     |
| Gingaw               | 7.8      |                            |          |          |          |          |          |          |          |          | 29.6     | 50.2     | 22.4     | 7.5      | 117.4     |
| Gisaw                | 1.4      | 26.6                       | 5.5      |          |          | 4.0      | 4.5      | 6.3      |          |          |          |          |          |          | 48.3      |
| lbis                 |          | 2.5                        | 1.2      | 2.7      |          |          |          |          |          |          |          |          |          |          | 6.4       |
| Ibis amihan          |          |                            |          | 29.4     | 228.7    | 532.0    | 0.8      |          |          |          |          |          |          |          | 790.9     |
| Kasili               |          | 5.1                        |          |          |          |          |          |          |          |          |          |          |          |          | 5.1       |
| Kikilo               | 4.5      | 48.2                       | 5.8      | 19.2     | 48.4     |          |          |          | 4.0      | 11.8     |          |          | 17.2     | 23.8     | 182.7     |
| Lampohon             |          |                            |          | 360.3    | 947.9    | 4985.6   | 341.7    | 182.8    | 102.7    | 5.3      |          |          |          |          | 6926.1    |
| Langob               |          |                            |          |          |          |          |          |          |          |          |          | 1.9      |          |          | 1.9       |
| Latab                |          |                            |          |          |          |          |          |          |          |          | 15.4     | 19.2     | 2.0      |          | 36.5      |
| Mole                 |          |                            |          | 22.5     |          |          |          |          |          |          |          |          |          |          | 22.5      |
| Pegok                |          | 12.0                       |          | 46.8     |          |          |          |          |          |          |          |          |          |          | 58.7      |
| Potpot               |          | 2.3                        |          |          |          |          |          |          |          |          |          |          |          |          | 2.3       |
| Salmoyete/<br>Bodbod | 0.4      |                            |          |          |          |          |          |          |          |          |          |          |          |          | 0.4       |
| Samin samin          |          |                            |          |          |          |          |          |          |          |          | 0.4      |          | 4.5      | 10.3     | 15.2      |
| Sapsap               |          | 3.0                        |          |          |          |          |          |          |          |          |          |          | 7.3      |          | 10.3      |
| Tilapia              |          | 11.7                       |          |          |          |          |          |          | 15.5     | 20.4     |          | 2.0      |          | 1.6      | 51.2      |
| Subtotal             | 59.6     | 342.0                      | 80.9     | 499.8    | 1225.0   | 5524.8   | 365.6    | 196.3    | 191.4    | 76.0     | 178.4    | 201.0    | 116.5    | 161.0    | 9218.0    |
| TOTAL                | 20,732.0 | 20,732.0 15,750.2 15,691.4 | 15,691.4 | 25,782.2 | 14,488.0 | 14,844.5 | 15,160.7 | 14,071.9 | 23,673.7 | 20,568.4 | 20,822.0 | 21,994.7 | 21,724.1 | 28,842.8 | 274,146.5 |

| LENGTH       |       |       |       | MONTHL | Y LENGTH | I FREQUE | ENCY DIS | TRIBUTIC | IN OF LAK | MONTHLY LENGTH FREQUENCY DISTRIBUTION OF LAKE MAINIT ELEOTRID | ELEOTRID |       |       |       |       |
|--------------|-------|-------|-------|--------|----------|----------|----------|----------|-----------|---|----------|-------|-------|-------|-------|
| (cm)         | Aug07 | Sep07 | Oct07 | Nov07  | Dec07    | Jan08    | Feb08    | Mar08    | Apr08     | May08   | Jun08    | Jul08 | Aug08 | Sep08 | Oct08 |
| 5.0 - 5.49   |       |       |       |        |          |          |          |          |           | 1.67  |          |       | 0.28  |       |       |
| 5.5 - 5.99   |       |       | 4     |        |          |          |          |          | 0.98      | 9.62  |          |       | 2.25  |       |       |
| 6.0 - 6.49   |       |       | 6.67  |        |          |          |          |          | 5.88      | 10.88   |          | 0.59  | 7.04  |       |       |
| 6.5 - 6.99   | 0.92  |       |       |        |          |          |          |          | 4.90      | 9.62  |          | 4.12  | 8.45  |       |       |
| 7.0 - 7.49   | 3.67  |       | 2.67  |        |          |          |          |          | 6.86      | 12.97   |          | 11.47 | 8.73  |       | 1.59  |
| 7.5 - 7.99   | 6.42  |       | 4.00  |        |          |          |          |          | 9.80      | 7.11  |          | 19.71 | 5.07  |       | 3.17  |
| 8.0 - 8.49   | 11.01 |       |       |        |          |          |          |          | 2.94      | 4.60  |          | 17.65 | 5.07  |       | 5.90  |
| 8.5 - 8.99   | 15.60 |       | 2.67  |        |          | 0.98     |          |          | 11.76     | 5.44  | 0.53     | 17.06 | 4.79  |       | 5.22  |
| 9.0 - 9.49   | 16.51 |       | 4.00  |        |          | 14.71    | 6.67     |          | 15.69     | 4.18  | 3.72     | 16.18 | 3.38  |       | 8.84  |
| 9.5 - 9.99   | 10.09 | 15.25 | 16.00 | 0.95   |          | 38.24    | 19.49    |          | 12.75     | 2.51  | 17.55    | 5.88  | 17.46 |       | 17.46 |
| 10.0 - 10.49 | 11.93 | 27.12 | 29.33 | 8.57   |          | 26.47    | 16.41    | 9.03     | 11.76     | 3.35  | 35.64    | 3.24  | 20.00 | 0.94  | 15.42 |
| 10.5 - 10.99 | 8.26  | 28.81 | 14.67 | 11.43  |          | 14.71    | 22.05    | 37.42    | 5.88      | 4.18  | 27.13    | 2.35  | 12.11 | 3.77  | 14.51 |
| 11.0 - 11.49 | 8.26  | 27.12 | 14.67 | 35.24  | 1.32     | 4.90     | 19.49    | 27.10    | 5.88      | 9.62  | 10.11    | 0.88  | 3.94  | 5.66  | 7.94  |
| 11.5 - 11.99 | 4.59  |       | 1.33  | 18.10  | 5.26     |          | 8.72     | 18.71    | 1.96      | 5.44  | 1.60     | 0.29  | 0.85  | 18.87 | 7.26  |
| 12.0 - 12.49 | 2.75  | 1.69  |       | 16.19  | 17.11    |          | 6.15     | 6.45     | 0.98      | 4.60  | 3.19     | 0.59  | 0.56  | 31.13 | 3.85  |
| 12.5 - 12.99 |       |       |       | 7.62   | 14.47    |          |          | 1.29     | 0.98      | 1.67  | 0.53     |       |       | 21.70 | 4.08  |
| 13.0 - 13.49 |       |       |       | 1.90   | 15.79    |          | 0.51     |          |           | 1.67  |          |       |       | 7.55  | 1.59  |
| 13.5 - 13.99 |       |       |       |        | 15.79    |          |          |          |           | 0.42  |          |       |       | 7.55  | 2.27  |
| 14.0 - 14.49 |       |       |       |        | 15.79    |          | 0.51     |          | 0.98      | 0.42  |          |       |       | 2.83  | 0.23  |
| 14.5 - 14.99 |       |       |       |        | 10.53    |          |          |          |           |   |          |       |       |       | 0.45  |
| 15.0 - 15.49 |       |       |       |        |          |          |          |          |           |   |          |       |       |       |       |
| 15.5 - 15.99 |       |       |       |        | 1.32     |          |          |          |           |   |          |       |       |       |       |
| 16.0 - 16.49 |       |       |       |        |          |          |          |          |           |   |          |       |       |       | 0.23  |
| 16.5 - 16.99 |       |       |       |        | 1.32     |          |          |          |           |   |          |       |       |       |       |
| 17.0 - 17.49 |       |       |       |        |          |          |          |          |           |   |          |       |       |       |       |
| 17.5 - 17.99 |       |       |       |        |          |          |          |          |           |   |          |       |       |       |       |
| 10 10 10     |       |       |       |        | 1 30     |          |          |          |           |   |          |       |       |       |       |

|        | otris agilis                  |  |
|--------|-------------------------------|--|
| Sex    | Gonadal Stage                 | Description  |
| Male   | Immature                      | Testis small, translucent, whitish, long, thin strips lying close to the vertebral column  |
|        | Developing or<br>Resting      | Testis white, flat, convoluted, easily visible to the naked eye, about 1/4 length of the body cavity   |
|        | Developed                     | Testis medium sized, white and convoluted, no milt produced when pressed or cut  |
|        | Ripe                          | Testis medium sized, opalescent white, drops of milt produced when pressed or Cut  |
|        | Spent                         | Testis shrunk, flabby, dirty white in color to translucent.  |
| Female | Immature                      | Ovary very small, pinkish red in color, close to vertebral column, no eggs visible to the naked eye  |
|        | Maturing virgin<br>or Resting | Ovary more extended, firm, small oocytes visible, giving ovary a grainy appearance and pale yellow color   |
|        | Developing                    | Ovary large, orange in color starting to swell the body cavity, contains orange colored ova of two sizes   |
|        | Gravid                        | Ovary large, filling or swelling the body cavity, when opened large<br>bright yellow ova spill out. Ovary yellow in color. Genital papilla<br>reddish and swollen. |
|        | Spent                         | Ovary shrunken, flaccid, contains a few residual eggs and many small<br>ova. Ovary filled with blood vessels giving a reddish coloration                           |

Appendix 5. Description of gonadal maturity stages of eleotrid goby (*H. agilis*) and the white goby (*G. giuris*) from Lake Mainit.

| <b>C1</b> |      |     |     |  |
|-----------|------|-----|-----|--|
| Glossoga  | bius | ฐาน | ris |  |

| Sex    | Gonadal Stage                 | Description  |
|--------|-------------------------------|--|
| Male   | Immature                      | Testis small, translucent, whitish, long, thin strips lying close to the vertebral column  |
|        | Developing or<br>Resting      | Testis white, flat, convoluted, easily visible to the naked eye, about 1/4 length of the body cavity   |
|        | Developed                     | Testis medium sized, white, no milt produced when pressed or cut   |
|        | Ripe                          | Testis medium sized, opalescent white, drops of milt produced when pressed or Cut  |
|        | Spent                         | Testis shrunk, flabby, dirty white in color to translucent.  |
| Female | Immature                      | Ovary very small, pinkish red in color, close to vertebral column, no eggs visible to the naked eye  |
|        | Maturing virgin<br>or Resting | Ovary more extended, firm, small oocytes visible, giving ovary a grainy appearance and pale yellow color   |
|        | Developing                    | Ovary large, pale yellow color starting to swell the body cavity, contains yellowish colored ova of two sizes  |
|        | Gravid                        | Ovary large, filling or swelling the body cavity, when opened large<br>bright yellow ova spill out. Ovary bright yellow in color. Genital<br>papilla reddish and swollen.        |
|        | Spent                         | Ovary shrunken, flaccid, contains a few residual eggs and many small<br>ova. Ovary filled with blood vessels giving a reddish coloration<br>Genital papilla reddish and swollen. |

| Appendix 6. Monthly gonadal maturity | ly gonadal | maturity | / frequei | ncy dist | frequency distribution of H. agilis. | of H. a | gilis. |     |        |             |        |     |         |              |
|--------------------------------------|------------|----------|-----------|----------|--------------------------------------|---------|--------|-----|--------|-------------|--------|-----|---------|--------------|
| Gonadal Maturity                     | Aug-07     | 07       | Sept-07   | -07      | Oct-07                               | 07      | Nov-07 | 07  | Dec-07 | 07          | Jan-08 | -08 | Feb-08  | 98<br>0      |
| Stage                                | Μ          | ш        | Μ         | ш        | Μ                                    | ш       | Μ      | ш   | Μ      | ш           | Μ      | ш   | Z       | ш            |
| Immature (I)                         | 0          | 0        | 0         | 0        | 4                                    | 13      | 0      | 0   | 19     | 0           | ы      | 0   | 80      | ~            |
| Maturing (II)                        | 62         | 31       | 76        | 41       | 41                                   | 35      | 34     | 20  | 52     | 7           | 46     | 47  | 32      | 20           |
| Mature (III)                         | 24         | 20       | 24        | 21       | 33                                   | 29      | 34     | 18  | 13     | 16          | 37     | 33  | 36      | 20           |
| Gravid (IV)                          | 7          | 14       | 0         | 15       | 19                                   | 9       | 8      | 36  | 0      | 78          | 7      | 12  | 23      | 54           |
| Spent (V)                            | 11         | 35       | 0         | 24       | 4                                    | 17      | 24     | 25  | 16     | 7           | 7      | 6   | ~       | 5            |
| Total                                | 100        | 100      | 100       | 100      | 100                                  | 100     | 100    | 100 | 100    | 100         | 100    | 100 | 100     | 100          |
| Gonadal Maturity                     | Mar-08     | 38       | Apr-08    | 08       | May-08                               | 08      | Jun-08 | 8   | Jul-08 | ~           | Aug-08 | 08  | Sept-08 | 98<br>108    |
| Stage                                | Z          | ш        | Σ         | ш        | Σ                                    | ш       | Σ      | ш   | Σ      | ш           | Σ      | ш   | Σ       | ш            |
| Immature (I)                         | 11         | 22       | 9         | 40       | 4                                    | 2       | 80     | 9   | 0      | <del></del> | 11     | 1   | 16      | <del>4</del> |
| Maturing (II)                        | 26         | 31       | 24        | 27       | 35                                   | 31      | 27     | 19  | 30     | 25          | 35     | 35  | 35      | 32           |
| Mature (III)                         | 43         | 21       | 32        | 42       | 33                                   | 23      | 20     | 17  | 36     | 16          | 20     | 7   | 14      | 26           |
| Gravid (IV)                          | 17         | 1<br>4   | 28        | 9        | 24                                   | 9       | 33     | 26  | 26     | 7           | 15     | 0   | 27      | 18           |
| Spent (V)                            | 7          | 13       | 10        | 15       | 4                                    | 38      | 12     | 32  | 6      | 51          | 19     | 45  | 80      | 1            |
| Total                                | 100        | 100      | 100       | 100      | 100                                  | 100     | 100    | 100 | 100    | 100         | 100    | 100 | 100     | 100          |

|            | а      | b      | R²     | n    |
|------------|--------|--------|--------|------|
| MALE       |        |        |        |      |
| Aug-07     | 0.0116 | 3.0410 | 0.9317 | 45   |
| Sep-07     | 0.0323 | 2.6800 | 0.7368 | 25   |
| Oct-07     | 0.0084 | 3.2072 | 0.9876 | 27   |
| Nov-07     | 0.0131 | 3.0111 | 0.7131 | 50   |
| Dec-07     | 0.0210 | 2.7076 | 0.9134 | 31   |
| Jan-08     | 0.1732 | 1.8686 | 0.3416 | 59   |
| Feb-08     | 0.0354 | 2.5689 | 0.7471 | 114  |
| Mar-08     | 0.0758 | 2.2772 | 0.6582 | 53   |
| Apr-08     | 0.0170 | 2.8794 | 0.9555 | 100  |
| May-08     | 0.0114 | 3.0685 | 0.9476 | 49   |
| Jun-08     | 0.0319 | 2.6336 | 0.8305 | 85   |
| Jul-08     | 0.0133 | 2.9778 | 0.9166 | 135  |
| Aug-08     | 0.0035 | 3.5942 | 0.9753 | 172  |
| Sep-08     | 0.0841 | 2.2971 | 0.6083 | 49   |
| Oct-08     | 0.0095 | 3.1398 | 0.9336 | 226  |
| All Male   | 0.0102 | 3.1073 | 0.9439 | 1220 |
| FEMALE     |        |        |        |      |
| Aug-07     | 0.0116 | 3.0248 | 0.9220 | 65   |
| Sep-07     | 0.0266 | 2.7103 | 0.6227 | 34   |
| Oct-07     | 0.0102 | 3.0809 | 0.9531 | 48   |
| Nov-07     | 0.0224 | 2.7860 | 0.7525 | 55   |
| Dec-07     | 0.0247 | 2.6597 | 0.8952 | 44   |
| Jan-08     | 0.1004 | 2.0951 | 0.4101 | 43   |
| Feb-08     | 0.0178 | 2.8564 | 0.8090 | 81   |
| Mar-08     | 0.0907 | 2.2031 | 0.7537 | 102  |
| Apr-08     | 0.0100 | 3.1018 | 0.9724 | 104  |
| May-08     | 0.0094 | 3.1375 | 0.9507 | 52   |
| Jun-08     | 0.0300 | 2.6596 | 0.8440 | 103  |
| Jul-08     | 0.0114 | 3.0291 | 0.9013 | 205  |
| Aug-08     | 0.0058 | 3.3468 | 0.9638 | 183  |
| Sep-08     | 0.0069 | 3.2738 | 0.8957 | 57   |
| Oct-08     | 0.0125 | 3.0038 | 0.8976 | 214  |
| All Female | 0.0096 | 3.1167 | 0.9511 | 1390 |
| Both Sexes | 0.0099 | 3.1104 | 0.9517 | 2826 |

Appendix 7. Length–Weight relationships for eleotrid goby (*Hypseleotris agilis*) collected from Lake Mainit, Philippines.

| SIZE        |       |       |       |       | MOI   | MONTHLY LENGTH FREQUENCY DISTRIBUTION | <b>VGTH FRE(</b> | QUENCY D | <b>ISTRIBUTI</b> | NO    |       |       |       |       |       |
|-------------|-------|-------|-------|-------|-------|---------------------------------------|------------------|----------|------------------|-------|-------|-------|-------|-------|-------|
| (cm)        | Aug07 | Sep07 | Oct07 | Nov07 | Dec07 | Jan08                                 | Feb08            | Mar08    | Apr08            | May08 | Jun08 | Jul08 | Aug08 | Sep08 | Oct08 |
| 4.1 - 5.0   |       |       |       |       |       |                                       |                  |          |                  |       | 0.12  | 0.68  |       |       |       |
| 5.1 - 6.0   | ~     |       | 0.69  |       |       |                                       |                  | 4.10     |                  |       | 2.11  | 5.01  | 0.15  |       |       |
| 6.1 - 7.0   | 7     |       | 2.75  |       |       |                                       |                  | 10.56    |                  |       | 8.22  | 5.69  | 1.93  |       | 0.16  |
| 7.1 - 8.0   | 5     |       | 7.90  |       | 2.94  | 1.03                                  |                  | 13.29    |                  |       | 12.09 | 12.76 | 5.65  | 1.30  | 00.0  |
| 8.1 - 9.0   | 21    |       | 20.27 |       | 2.94  | 3.08                                  | 0.51             | 8.94     |                  |       | 9.62  | 16.63 | 8.18  | 8.46  | 0.79  |
| 9.1 - 10.0  | 6     |       | 21.65 |       | 3.92  | 7.69                                  | 31.79            | 5.09     |                  | 0.18  | 12.32 | 11.16 | 10.12 | 11.06 | 5.85  |
| 10.1 - 11.0 | 5     |       | 8.59  |       | 12.75 | 13.85                                 | 40.51            | 6.34     | 0.61             | 11.91 | 11.38 | 5.69  | 9.08  | 6.72  | 13.59 |
| 11.1 - 12.0 | 9     | 6.93  | 8.93  |       | 17.65 | 22.05                                 | 23.59            | 6.46     | 5.49             | 18.91 | 16.08 | 12.98 | 5.95  | 11.50 | 13.74 |
| 12.1 - 13.0 | 2     | 48.51 | 18.56 | 10.91 | 10.78 | 21.54                                 | 3.08             | 14.04    | 35.98            | 29.77 | 16.31 | 22.10 | 14.43 | 28.42 | 16.43 |
| 3.1 - 14.0  | 16    | 28.71 | 9.28  | 44.55 | 7.84  | 15.90                                 |                  | 15.28    | 37.20            | 25.74 | 10.21 | 6.83  | 26.79 | 18.87 | 20.06 |
| 4.1 - 15.0  | 13    | 10.89 | 0.69  | 35.45 | 9.80  | 12.82                                 | 0.51             | 7.70     | 18.90            | 8.06  | 1.41  | 0.46  | 10.57 | 6.51  | 10.58 |
| 5.1 - 16.0  | 8     | 0.99  | 0.69  | 8.18  | 9.80  | 0.51                                  |                  | 2.48     | 1.83             | 2.63  | 0.12  |       | 3.27  | 3.47  | 5.69  |
| 6.1 - 17.0  | 7     | 1.98  |       |       | 10.78 | 1.03                                  |                  | 2.24     |                  | 0.35  |       |       | 1.79  | 3.47  | 3.48  |
| 7.1 - 18.0  | 2     |       |       |       | 2.94  | 0.51                                  |                  | 1.99     |                  | 1.23  |       |       | 1.49  | 0.22  | 2.69  |
| 8.1 - 19.0  | 2     | 1.98  |       | 0.91  | 4.90  |                                       |                  | 0.75     |                  | 0.18  |       |       | 0.15  |       | 3.79  |
| 19.1 - 20.0 | -     |       |       |       | 0.00  |                                       |                  | 0.12     |                  | 0.88  |       |       | 0.30  |       | 1.42  |
| 20.1 - 21.0 |       |       |       |       | 2.94  |                                       |                  | 0.25     |                  | 0.18  |       |       | 0.15  |       | 1.58  |
| 21.1 - 22.0 |       |       |       |       |       |                                       |                  | 0.12     |                  |       |       |       |       |       | 0.16  |
| 22.1 - 23.0 |       |       |       |       |       |                                       |                  | 0.12     |                  |       |       |       |       |       |       |
| 23.1 - 24.0 |       |       |       |       |       |                                       |                  |          |                  |       |       |       |       |       |       |
| 241-250     |       |       |       |       |       |                                       |                  | 0.12     |                  |       |       |       |       |       |       |

Appendix 8. Monthly length frequency distribution of the white goby (Glossogobius giuris) from Lake Mainit, Philippines.

| <b>Gonadal Maturity</b> | Aug-07 | -07 | Sept-07 | t-07 | Oct-07 | -07 | Nov-07 | 07  | Dec-07 | -07 | Jan-08 | -08 | Feb-08 | -08 | Mar-08 | -08 |
|-------------------------|--------|-----|---------|------|--------|-----|--------|-----|--------|-----|--------|-----|--------|-----|--------|-----|
| Stage                   | Μ      | ц   | Μ       | Н    | Μ      | ц   | Μ      | F   | Μ      | ц   | Μ      | Ч   | Μ      | F   | Μ      | Ц   |
| Immature                | 8      | 17  | 0       | 0    | 59     | 47  | 0      | 0   | 16     | 15  | 15     | 17  | 8      | 1   | 13     | 9   |
| Maturing                | 35     | 40  | 42      | 48   | 4      | 13  | 40     | 26  | 24     | 40  | 41     | 12  | 32     | 20  | 49     | 21  |
| Mature                  | З      | 16  | 7       | 5    | С      | 4   | 13     | 4   | 22     | 8   | L      | 12  | 36     | 20  | 28     | 14  |
| Gravid                  | 0      | 9   | 0       | L    | 0      | 4   | ю      | 10  | 0      | 6   | 0      | 39  | 23     | 54  | 8      | 46  |
| Spent                   | 54     | 21  | 56      | 39   | 34     | 31  | 43     | 60  | 37     | 28  | 37     | 20  | 1      | 5   | 7      | 14  |
| Total                   | 100    | 100 | 100     | 100  | 100    | 100 | 100    | 100 | 100    | 100 | 100    | 100 | 100    | 100 | 100    | 100 |

Appendix 9. Monthly gonadal maturity frequency distribution of G. giuris.

Appendix 9. Continued.

| <b>Gonadal Maturity</b> | Apr-08 | -08 | May- | -08 | Jun- | 08  | Jul-( | <b>08</b> | Aug- | 08  | Sept- | <u>.</u> 08 | Oct-08 | 08  |
|-------------------------|--------|-----|------|-----|------|-----|-------|-----------|------|-----|-------|-------------|--------|-----|
| Stage                   | Μ      | Н   | Μ    | F   | Μ    | F   | Μ     | Ъ         | Μ    | F   | Μ     | Ч           | Μ      | Ч   |
| Immature                | ю      | 1   | 14   | 9   | 19   | 22  | 6     | ٢         | 7    | 0   | З     | 7           | 0      | 7   |
| Maturing                | 42     | 25  | 35   | 33  | 26   | 13  | 44    | 48        | 40   | 33  | 36    | 37          | 42     | 31  |
| Mature                  | 39     | 8   | 21   | 14  | 15   | 11  | 25    | 13        | 20   | 16  | 14    | 19          | 22     | 24  |
| Gravid                  | 13     | 42  | 15   | 25  | 13   | 15  | 13    | 14        | 22   | 15  | 25    | 5           | 24     | 13  |
| Spent                   | С      | 24  | 15   | 22  | 27   | 39  | 6     | 18        | 16   | 36  | 22    | 38          | 12     | 30  |
| Total                   | 100    | 100 | 100  | 100 | 100  | 100 | 100   | 100       | 100  | 100 | 100   | 100         | 100    | 100 |

|            | а      | b       | R²      | n    |
|------------|--------|---------|---------|------|
| MALE       |        |         |         |      |
| Aug-07     | 0.0036 | 3.39562 | 0.98892 | 37   |
| Sep-07     | 0.0216 | 2.70963 | 0.92427 | 45   |
| Oct-07     | 0.0054 | 3.24877 | 0.97652 | 68   |
| Nov-07     | 0.0081 | 3.05792 | 0.93962 | 30   |
| Dec-07     | 0.0053 | 3.17633 | 0.98163 | 49   |
| Jan-08     | 0.0027 | 3.47580 | 0.95258 | 82   |
| Feb-08     | 0.0354 | 2.56890 | 0.74710 | 114  |
| Mar-08     | 0.0025 | 3.47918 | 0.95288 | 224  |
| Apr-08     | 0.0417 | 2.44189 | 0.75623 | 67   |
| May-08     | 0.0259 | 2.61290 | 0.82833 | 532  |
| Jun-08     | 0.0109 | 2.93496 | 0.95980 | 285  |
| Jul-08     | 0.0062 | 3.15702 | 0.98405 | 176  |
| Aug-08     | 0.0095 | 3.00544 | 0.94795 | 297  |
| Sep-08     | 0.0048 | 3.29173 | 0.97989 | 272  |
| Oct-08     | 0.0081 | 3.07581 | 0.84973 | 271  |
| All Male   | 0.0088 | 3.03475 | 0.92958 | 2549 |
| FEMALE     |        |         |         |      |
| Aug-07     | 0.0040 | 3.36179 | 0.98163 | 63   |
| Sep-07     | 0.0234 | 2.68679 | 0.91979 | 56   |
| Oct-07     | 0.0053 | 3.24184 | 0.94349 | 223  |
| Nov-07     | 0.0053 | 3.20813 | 0.76304 | 80   |
| Dec-07     | 0.0046 | 3.23226 | 0.97018 | 53   |
| Jan-08     | 0.0038 | 3.36065 | 0.81685 | 113  |
| Feb-08     | 0.0178 | 2.85645 | 0.80903 | 81   |
| Mar-08     | 0.0039 | 3.32479 | 0.93543 | 290  |
| Apr-08     | 0.0308 | 2.56930 | 0.83488 | 97   |
| May-08     | 0.0190 | 2.74274 | 0.84939 | 610  |
| Jun-08     | 0.0111 | 2.93303 | 0.95282 | 369  |
| Jul-08     | 0.0064 | 3.14960 | 0.98130 | 246  |
| Aug-08     | 0.0078 | 3.08617 | 0.92644 | 375  |
| Sep-08     | 0.0105 | 2.97581 | 0.74357 | 189  |
| Oct-08     | 0.0087 | 3.05283 | 0.96603 | 362  |
| All Female | 0.0079 | 3.07920 | 0.92731 | 3207 |
| Both Sexes | 0.0051 | 3.24574 | 0.94143 | 6262 |

Appendix 10. Length–weight relationship in the white goby (*Glossogobius giuris*) collected from Lake Mainit, Philippines.